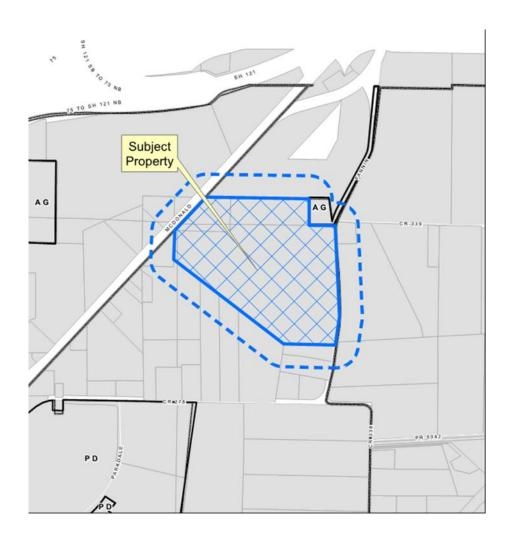
Hwy 5 Multi-Family and Commercial Annexation and Zoning Request

21-0004A (Annexation)

21-0038Z (Zoning)

Location Map

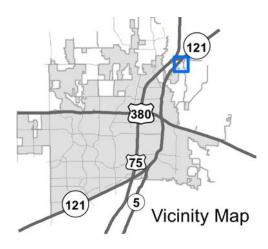


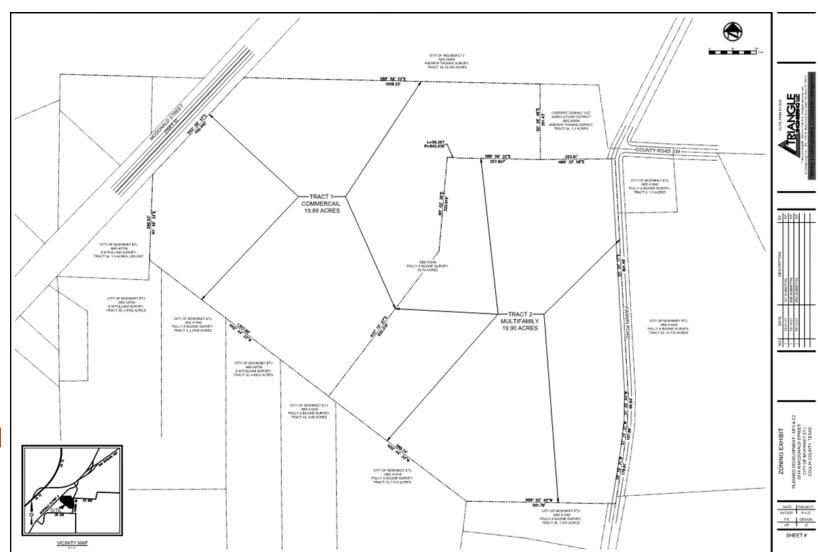




Aerial Exhibit







Proposed Zoning Exhibit

ANNEXATION ITEMS/INFORMATION

 Annexation Ordinance, including Municipal Services Plan



Annexation Facilities Agreement





ZONING ITEMS/INFORMATION

Proposed Zoning: "PD" –
Planned Development District

