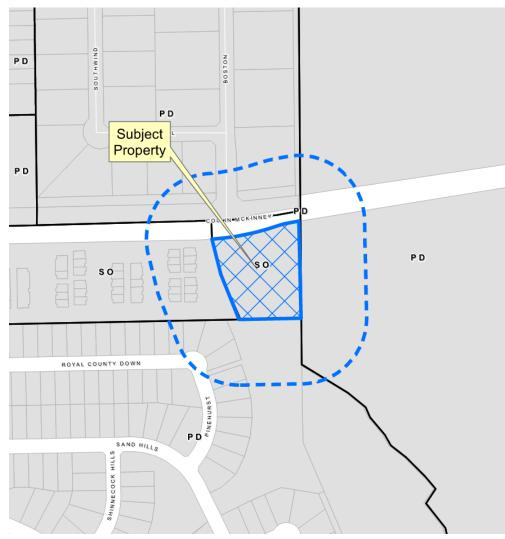
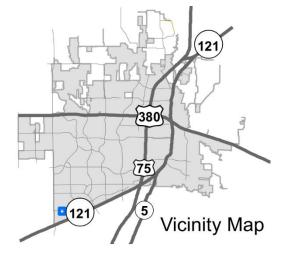
# CR Charitable Golf Telecommunications Tower

22-0022SUP

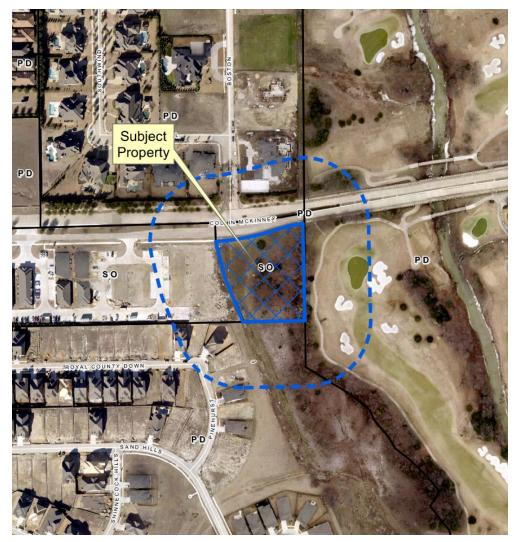
## **Location Map**

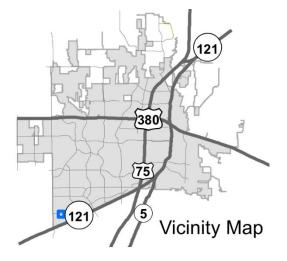






## **Aerial Exhibit**

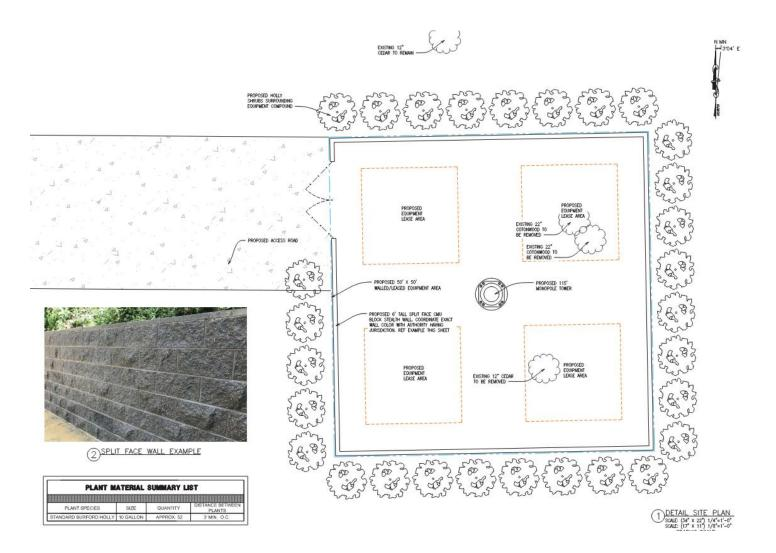




# Proposed Specific Use Permit Exhibit



## **Proposed Screening and Landscape**



# **Proposed Elevation**

