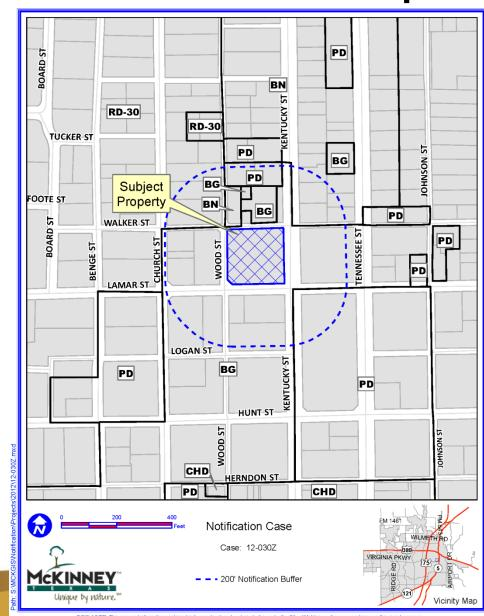
Case No. 12-030Z

Conduct a Public Hearing to Consider/Discuss/Act on the Request by Roland Foerster Civil Engineer, on Behalf of First United Methodist Church of McKinney, for Approval of a Request to Rezone Approximately 0.90 Acres from "BG" - General Business District and "H" - Historic Preservation Overlay District to "PD" -Planned Development District and "H" - Historic Preservation Overlay District, Generally to Modify the Development Standards, Located on the Northwest Corner of Kentucky Street and Lamar Street.



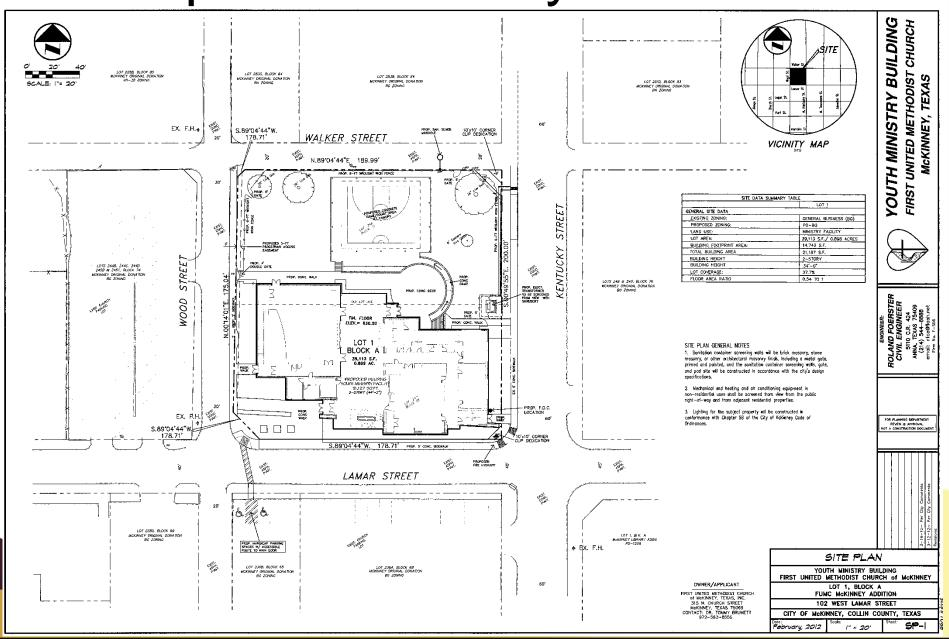
Location Map



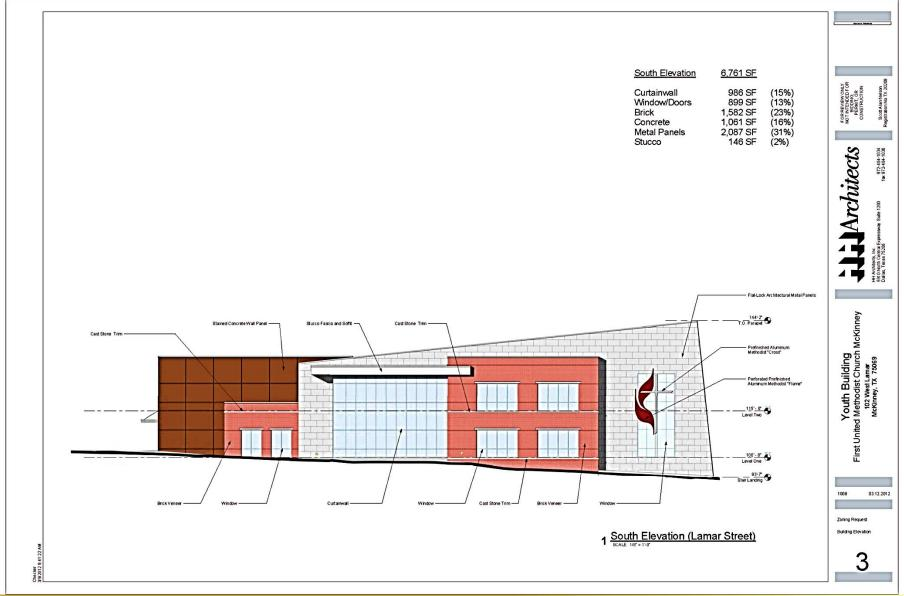


DISCLAIMER: This map and information contained in it were developed exclusively for use by the City of McKinney. Any use or reliance on this map by anyonese is at that party's risk and without lability to the City of McKinney. It's officials or employees for any discrepancies, errors, or variances which may exist

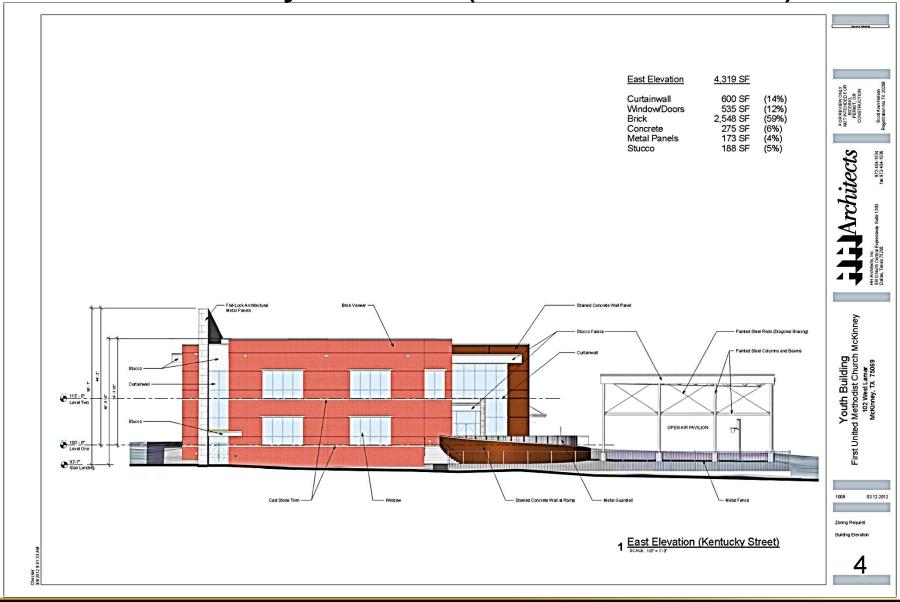
Proposed Site Layout Exhibit



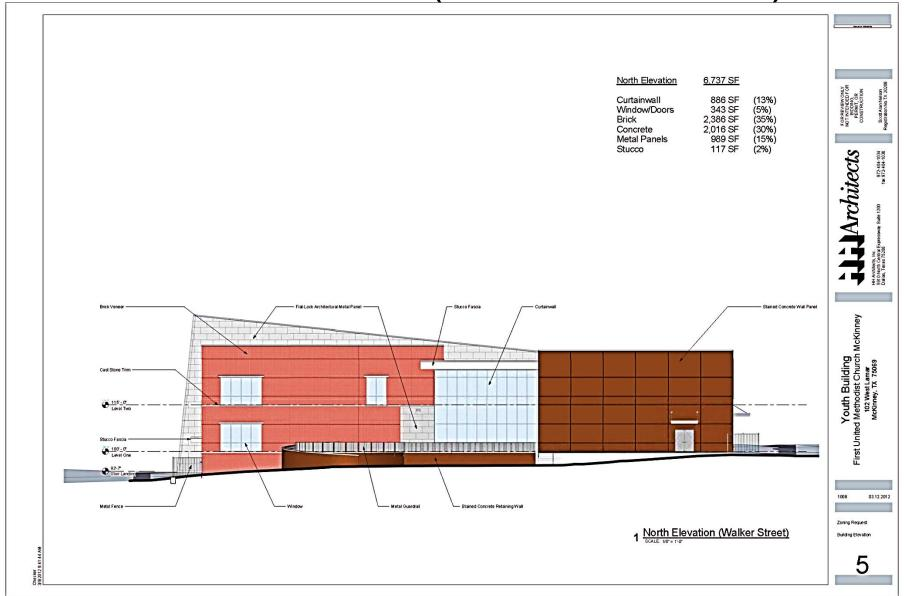
Proposed Architectural Elevation - Lamar Street (South Elevation)



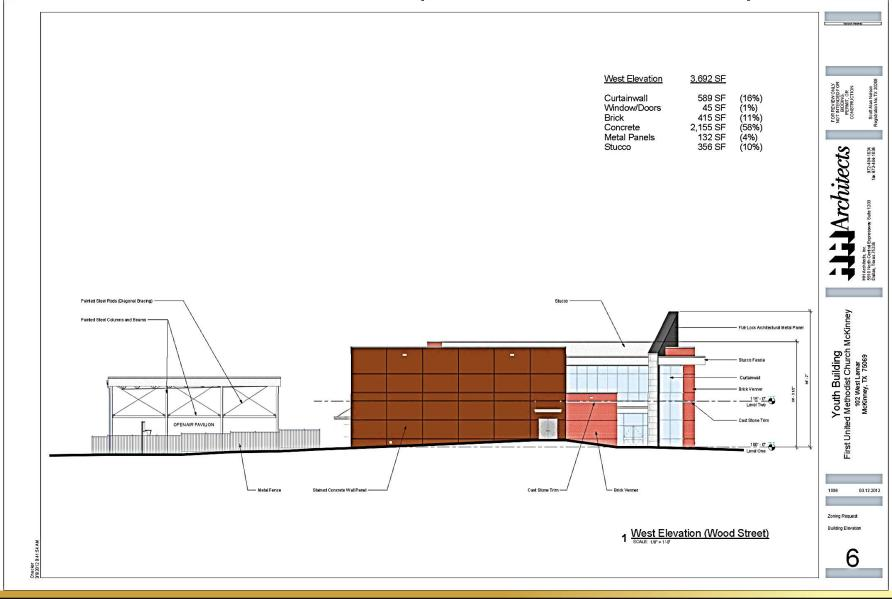
Proposed Architectural Elevation - Kentucky Street (East Elevation)



Proposed Architectural Elevation - Walker Street (North Elevation)



Proposed Architectural Elevation - Wood Street (West Elevation)



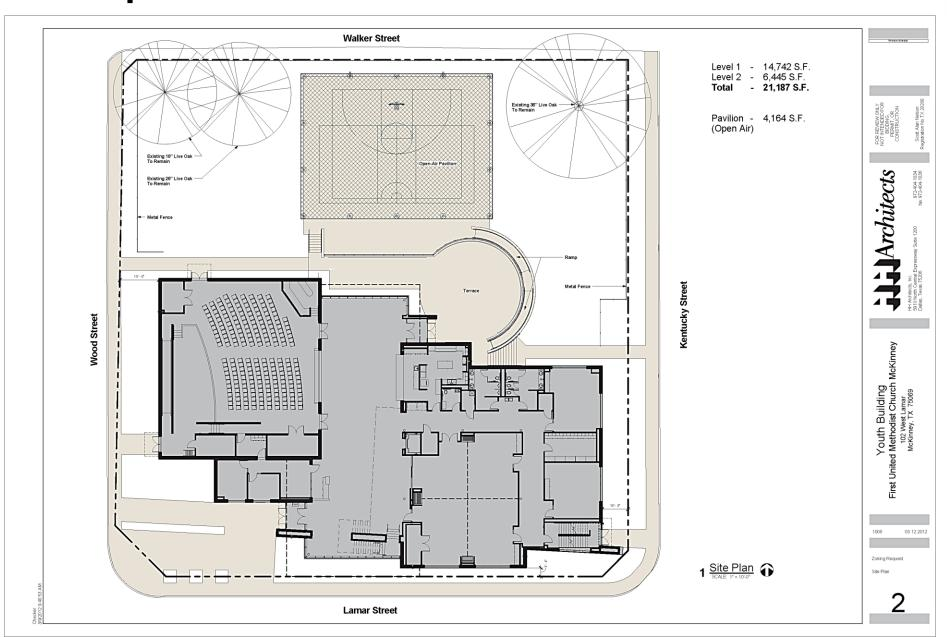
Proposed Architectural Elevations



Note: For representational purposes only.

View From Northeast

Proposed Architectural Floor Plan



Bird's Eye View From South





Staff Recommendation

 Staff recommends approval of the proposed rezoning request as outlined in the Staff Report

