ECOMMUNITY SISSION

McKinney 2040

McKinney Community Development Corporation June 16, 2016






What is a Comprehensive Plan?

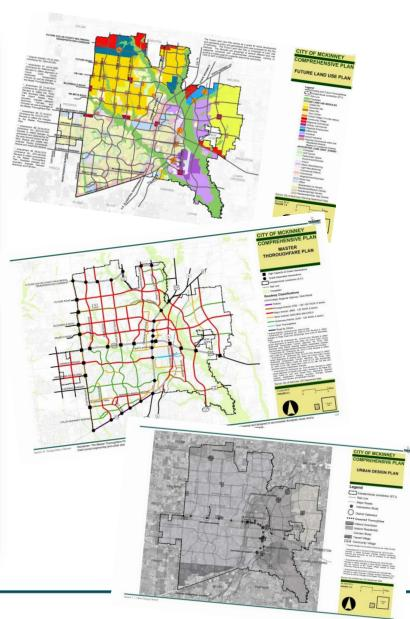
- A document that states a community's desired vision for the future.
- Consists of a single plan or coordinated set of plans organized by subject and geographic area.
- Includes but is not limited to provisions for future land use, transportation and public facilities.

While a comprehensive plan states the community's vision for the future, it does **not** constitute zoning regulations or establish zoning district boundaries.



2004 McKinney Comprehensive Plan





How is a Comprehensive Plan Used?

- Used to coordinate and guide the establishment of development regulations.
- Used to provide a basis for future zoning decisions.
- Helps to guide public investments in transportation and other infrastructure improvements that aide in guiding future development.



Comprehensive Plan Update ONE McKINNEY 2040



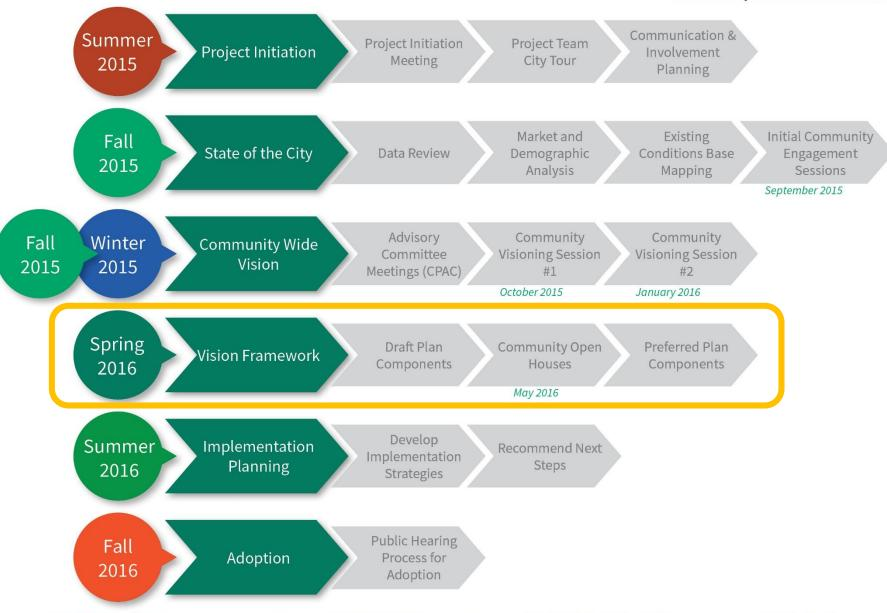
Why are we updating the Comprehensive Plan?

- McKinney's City Charter requires a Comprehensive Plan
- Current Comprehensive Plan was adopted in 2004, much has changed in the past 12 years
- o Population growth to over 160,000 residents
- o High level of development has taken place
- o Texas Local Government Code requires zoning regulations to be adopted in accordance with a comprehensive plan.

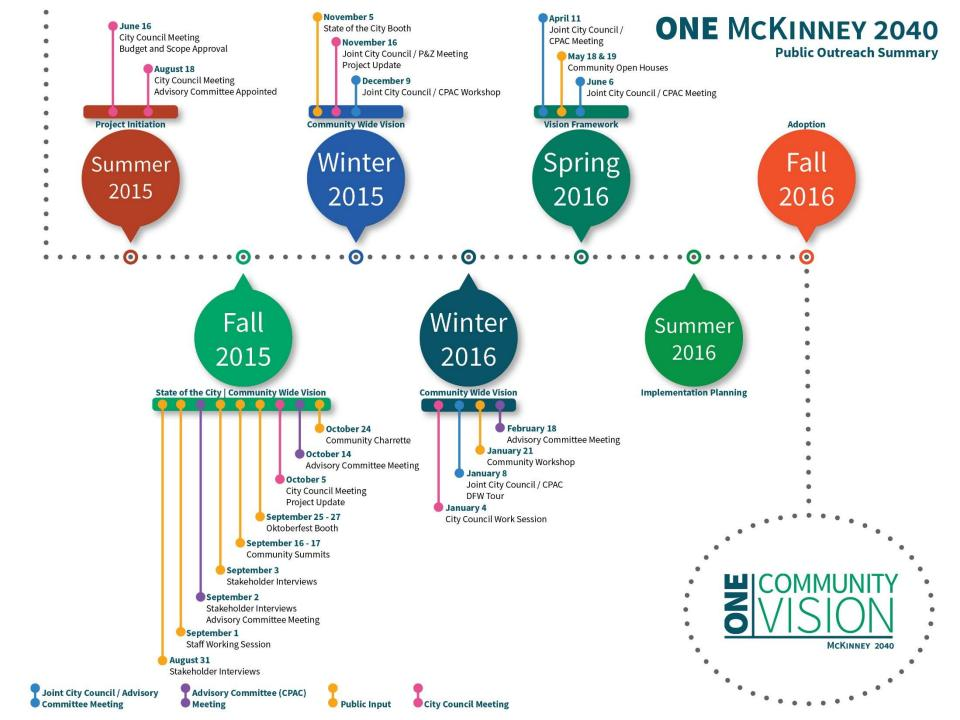
ONE COMMUNITY. ONE VISION. ONE MCKINNEY 2040

ONE McKINNEY 2040:

Overall Scope and Process Timeline •



ONE COMMUNITY. ONE VISION. ONE MCKINNEY 2040



ONE McKinney 2040 Plan Document Outline

Executive Summary and Overview

Brief background to what this plan is and how it was created

Citywide Strategy

- Vision Statement and Guiding Principles
- Preferred Scenario
- Direction on key topics that affect the entire city (i.e. economic development, preservation, etc)

District Strategies

- Direction specific to each individual district
- The first 'District' is the developed city

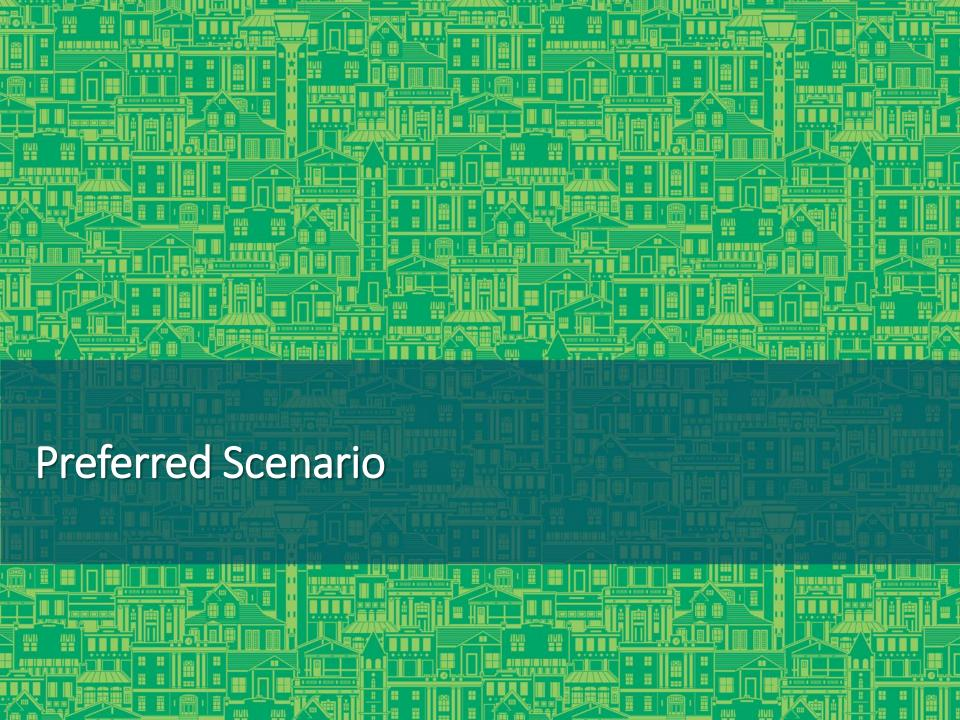
Implementation

Priority action steps to carry out the plan

Appendices

 Detailed background information for someone needing more detail on the plan's preparation and analysis





Creating a Preferred Scenario

Community Charrette

CommunityViz Growth Mapping Exercise
11 Table Maps (Several with Common Threads)

Joint City Council / CPAC Workshop #1

Scenario Frameworks for Development of 3
Alternative Scenarios

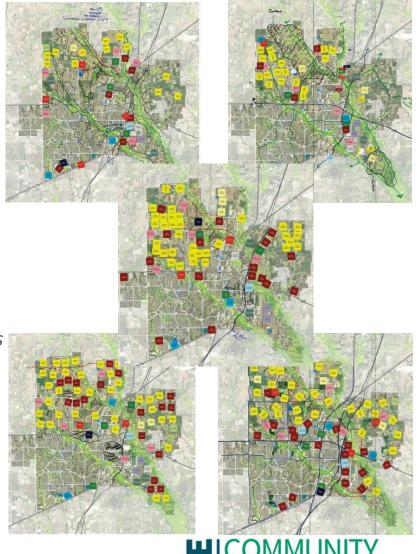
Community Workshop

Feedback on 3 Alternative Scenarios
Current Trend, Distinctive Districts & Focused Options

CPAC Meeting

Develop Single CPAC Preferred Scenario

Joint City Council / CPAC Workshop #2



Community Charrette

CommunityViz Growth Mapping Exercise 11 Table Maps (Several with Common Threads)

Joint City Council / CPAC Workshop #1

Scenario Frameworks for Development of 3
Alternative Scenarios

Community Workshop

Feedback on 3 Alternative Scenarios
Current Trend, Distinctive Districts & Focused Options

CPAC Meeting

Develop Single CPAC Preferred Scenario

Joint City Council / CPAC Workshop #2





Community Charrette

CommunityViz Growth Mapping Exercise 11 Table Maps (Several with Common Threads)

Joint City Council / CPAC Workshop #1

Scenario Frameworks for Development of 3
Alternative Scenarios

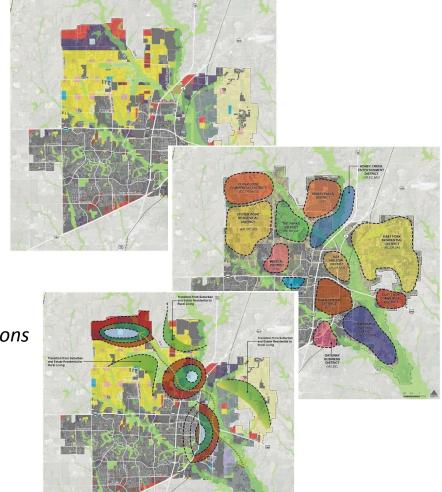
Community Workshop

Feedback on 3 Alternative Scenarios
Current Trend, Distinctive Districts & Focused Options

CPAC Meeting

Develop Single CPAC Preferred Scenario

Joint City Council / CPAC Workshop #2





Community Charrette

CommunityViz Growth Mapping Exercise
11 Table Maps (Several with Common Threads)

Joint City Council / CPAC Workshop #1

Scenario Frameworks for Development of 3
Alternative Scenarios

Community Workshop

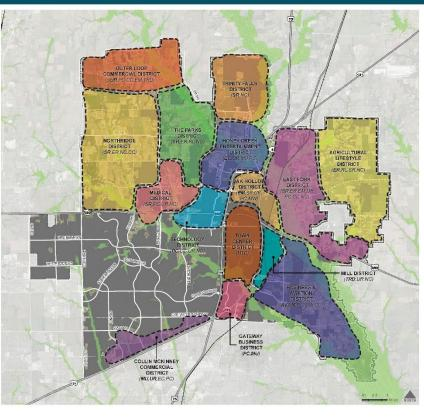
Feedback on 3 Alternative Scenarios
Current Trend, Distinctive Districts & Focused Option

CPAC Meeting

Develop Single CPAC Preferred Scenario

Joint City Council / CPAC Workshop #2







Community Charrette

CommunityViz Growth Mapping Exercise 11 Table Maps (Several with Common Threads)

Joint City Council / CPAC Workshop #1

Scenario Frameworks for Development of 3
Alternative Scenarios

Community Workshop

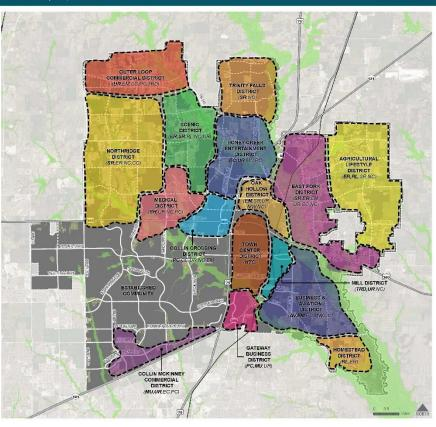
Feedback on 3 Alternative Scenarios
Current Trend, Distinctive Districts & Focused Opti

CPAC Meeting

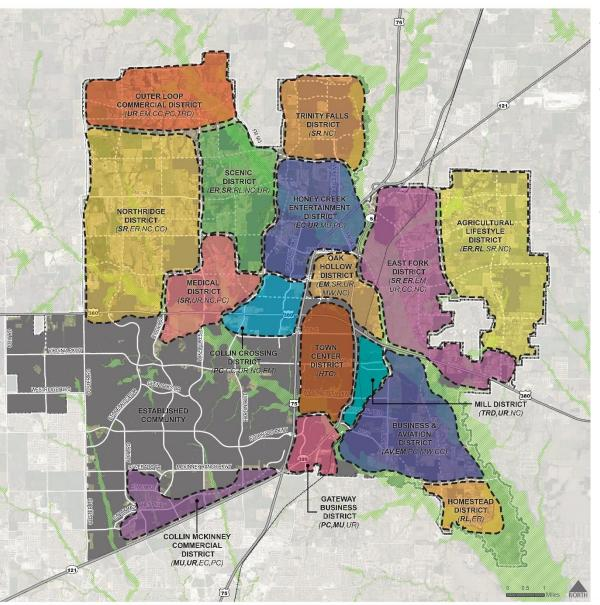
Develop Single CPAC Preferred Scenario

Joint City Council / CPAC Workshop #2









- Scenario based on PlaceTypes instead of land uses.
- City divided into 16 Districts centered on existing natural assets, economic drivers, or other features.
- Each has a unique mix of PlaceTypes.



Place Types – the Scenario 'Palette'



Rural Living (RL)



Urban Residential (UR)



Neighborhood Commercial (NC)



Estate Residential (ER)



Entertainment Center (EC)



Commercial Center (CC)



Suburban Residential (SR)



Transit Ready Development (TRD)



Mixed-Use Center (MU)



Historic Town Center (HTC)



Employment Mix (EM)



Professional Campus (PC)

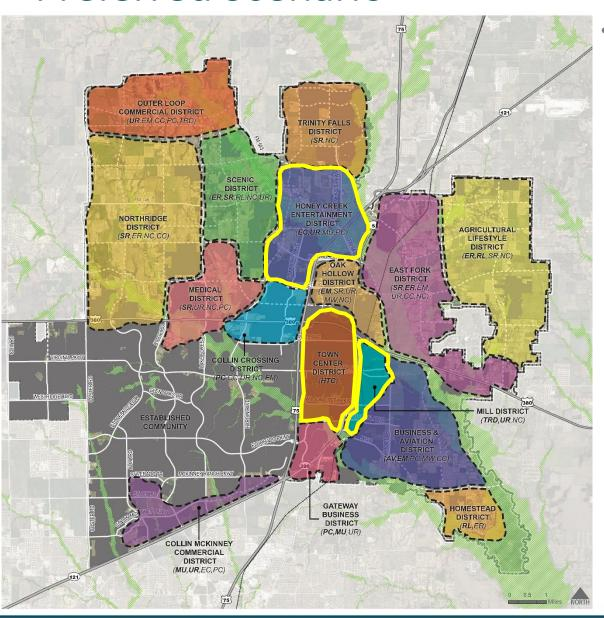


Manufacturing & Warehouse (MW)



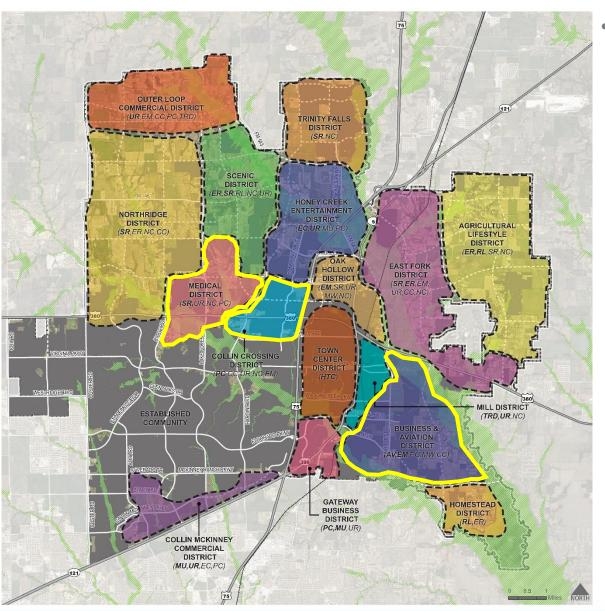
Aviation (AV)





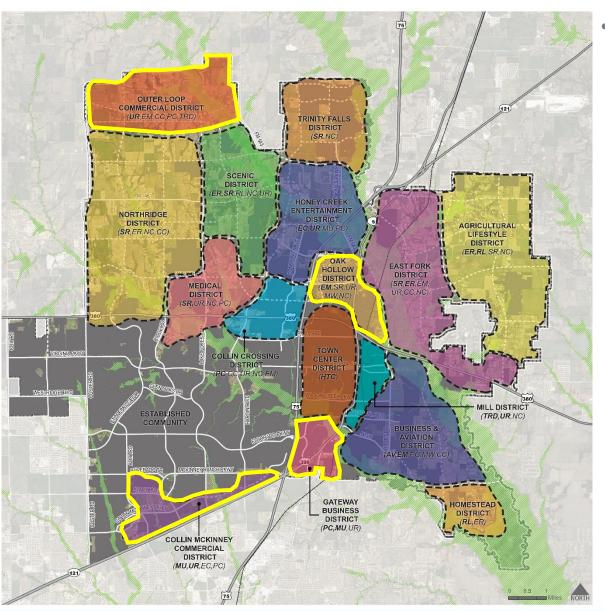
- Grouped into five sets of similar Districts.
 - Cultural & Entertainment
 - Economic Assets
 - Transportation-Focused
 - Housing & Neighborhood
 - Natural Assets





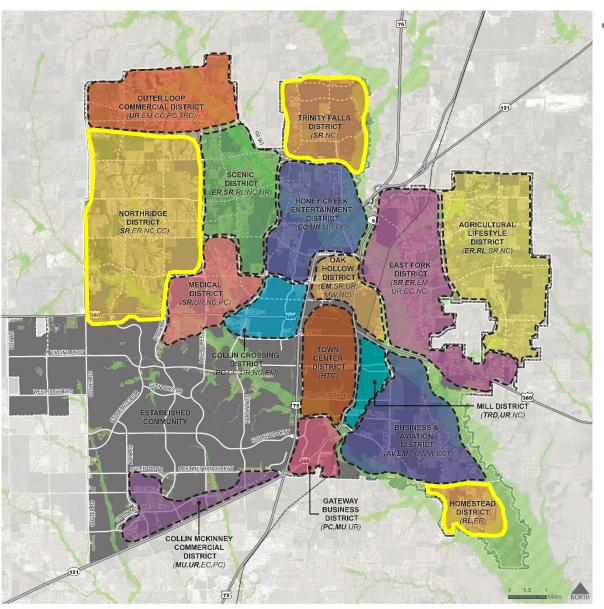
- Grouped into five sets of similar Districts.
 - Cultural & Entertainment
 - Economic Assets
 - Transportation-Focused
 - Housing & Neighborhood
 - Natural Assets





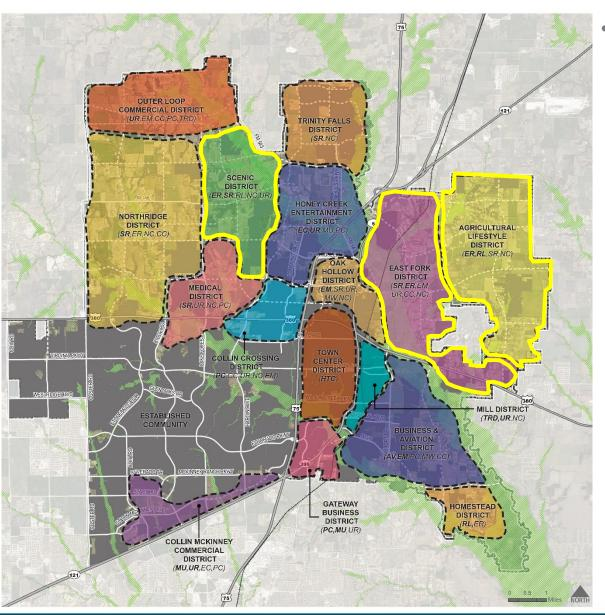
- Grouped into five sets of similar Districts.
 - Cultural & Entertainment
 - Economic Assets
 - Transportation-Focused
 - Housing & Neighborhood
 - Natural Assets





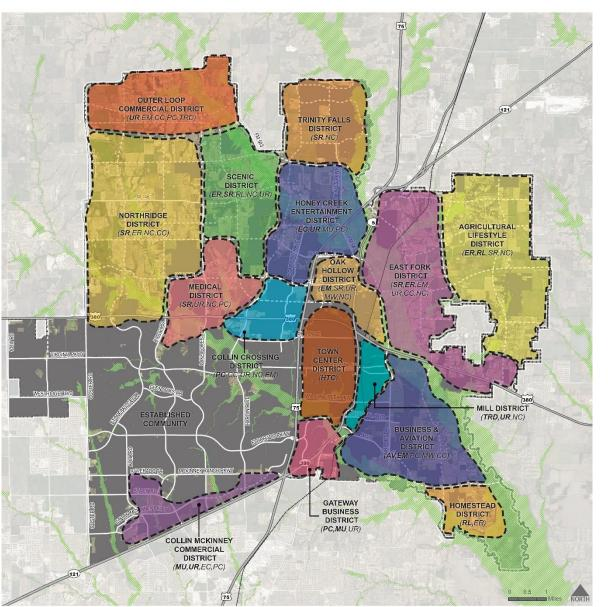
- Grouped into five sets of similar Districts.
 - Cultural & Entertainment
 - Economic Assets
 - Transportation-Focused
 - Housing & Neighborhood
 - Natural Assets





- Grouped into five sets of similar Districts.
 - Cultural & Entertainment
 - Economic Assets
 - Transportation-Focused
 - Housing & Neighborhood
 - Natural Assets





Results In...

2040 Population: **284,000**

2040 New Residential Units: 54,900

Housing Type	Added Units	% Market Share
Low-Density	30,700	24%
Medium-Density	13,200	25%
High-Density	11,000	25%

2040 Total Employment: **138,000** 2040 Added Non-Res: **26.8MM sq ft**

Employment Type	Added SQFT	% Market Share
Retail	7.7 MM	54%
Office	11 MM	51%
Industrial	8.1 MM	14%

Next Steps

- Continue Developing Plan Components
- City Council Work Sessions
 - July 25

Stay in the Know!



www.onemckinney2040.com



972.547.7400



ATTN: Planning Department 221 N. Tennessee Street McKinney, TX 75069



info@onemckinney2040.com



facebook.com/ONEMcKinney2040



@PlanMcKinney | @CityOfMcKinney



linkedin.com/company/one-mckinney-2040



Questions?

