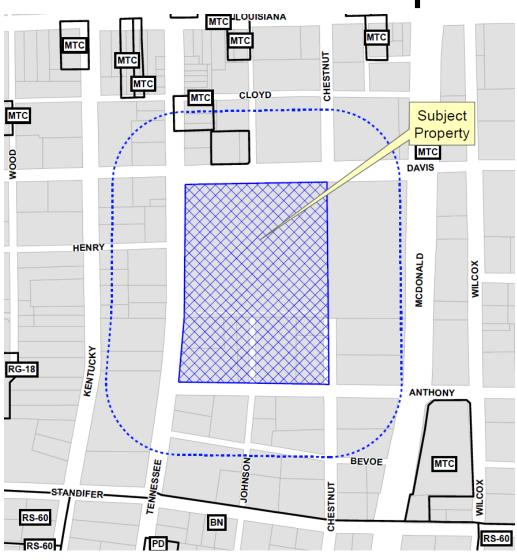
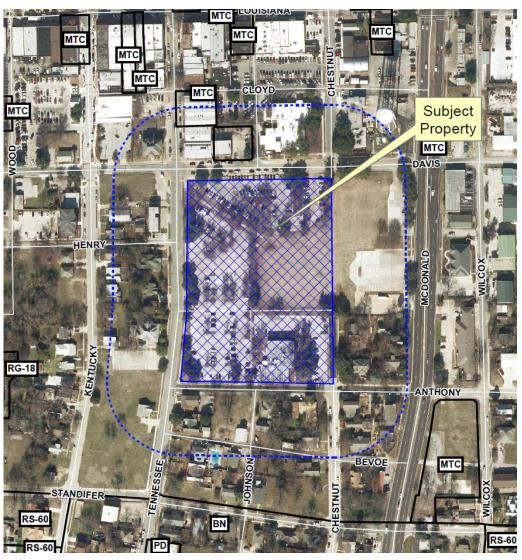
Downtown McKinney
Blocks A & B
Site Plan and Facade Plan
16-166SP



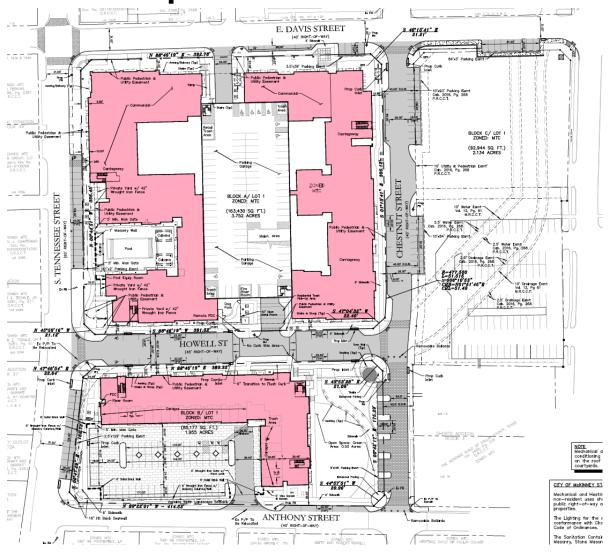
Location Map



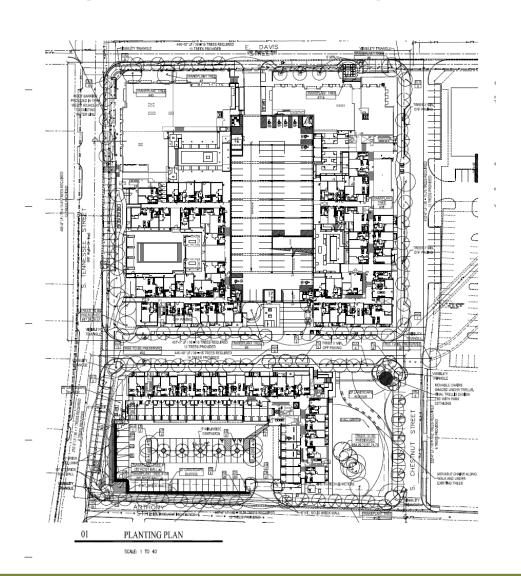
Aerial Exhibit



Proposed Site Plan



Proposed Landscape Plan









Material % Calculations (Det	
	% To
Brick	8
Cementitious Panel	1
Metal Panel	

Glazing % Calculations (Det		
	Gross Sqft	Glazing S
Level 1	4088 Sqft	2106 S
Level 2	3718 Sqft	1314 Sc
Level 3	3718 Sqft	1314 Sc
Level 4	3137 Sqft	1360 S

NOTE: Retail HVAC equipment & screened in private courtyal Residential HVAC equipment I on roof courtyard side.









BLOCK A SOUTH ELEVATION (HOWELL ST)







BLOCK A SOUTH POOL COURTYARD ELEVATION



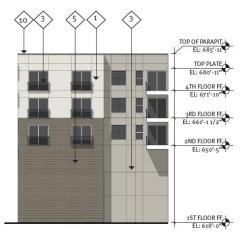


BLOCK A SOUTH COURTYARD A ELEVATION





BLOCK A EAST COURTYARD A ELEVATION



BLOCK A SOUTH COURTYARD B ELEVATION

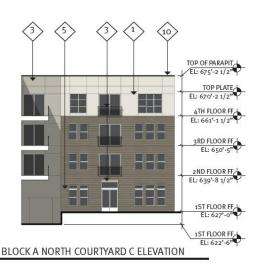








BLOCK A SOUTH COURTYARD C ELEVATION



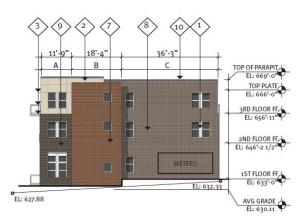




O1 BLOCK B NORTH ELEVATION (HOWELL ST)

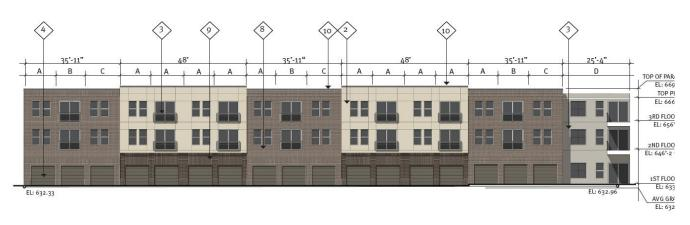






O1 BLOCK B WEST ELEVATION (TENNESSEE ST)





01 BLOCK B SOUTH ELEVATION (ANTHONY ST)



Material % Calculatio	ns (Detail 01	+ 02
	% Total	%
Brick	71%	
Cementitious Panel	29%	
Metal Panel	0%	Ex

