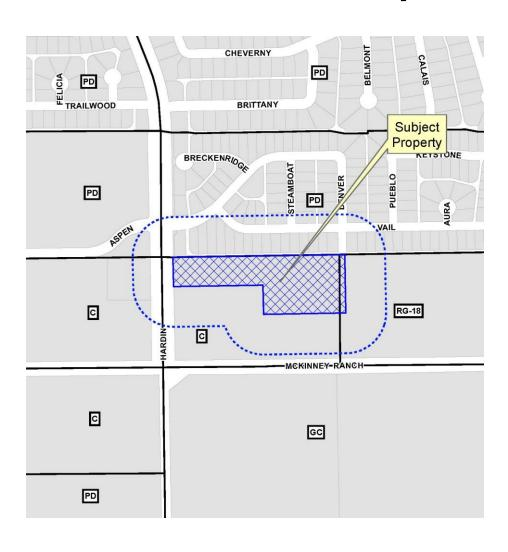
Simply Storage Specific Use Permit 16-165SUP



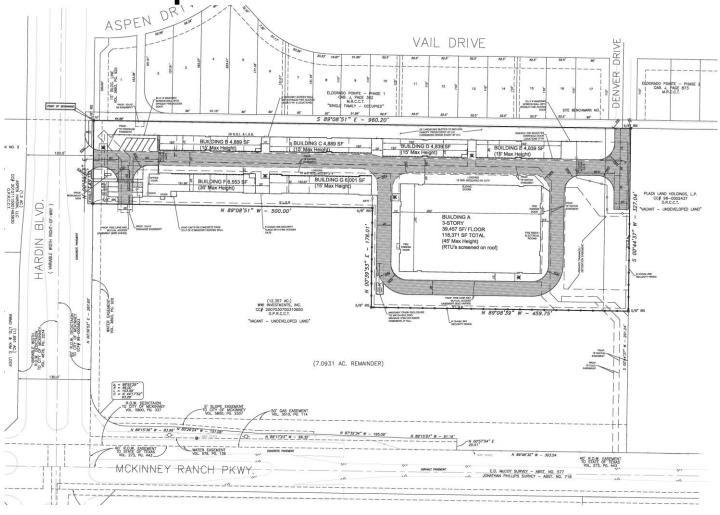
Location Map



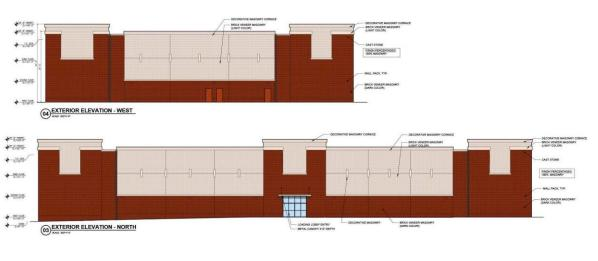
Aerial Exhibit

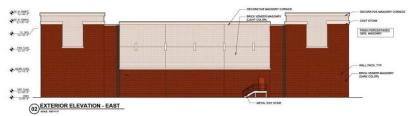



Proposed SUP Exhibit



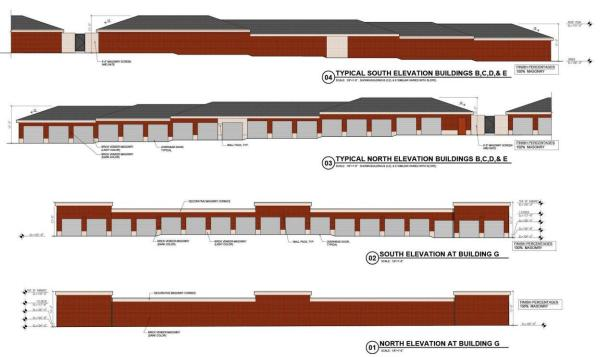
Proposed Elevations







Proposed Elevations

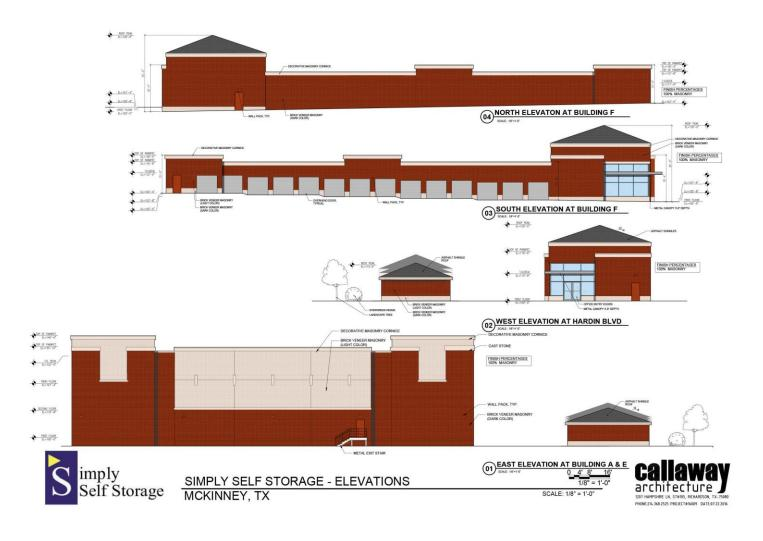








Proposed Elevations



Proposed Open Space



Proposed Self-Storage Density Map

