Land Use and Tax Base Summary for Module 10

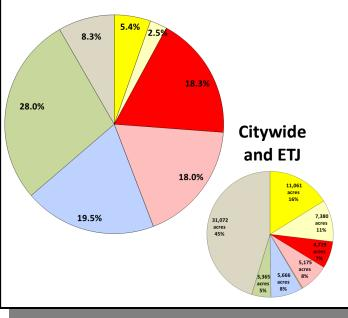
16-194Z Rezoning Request

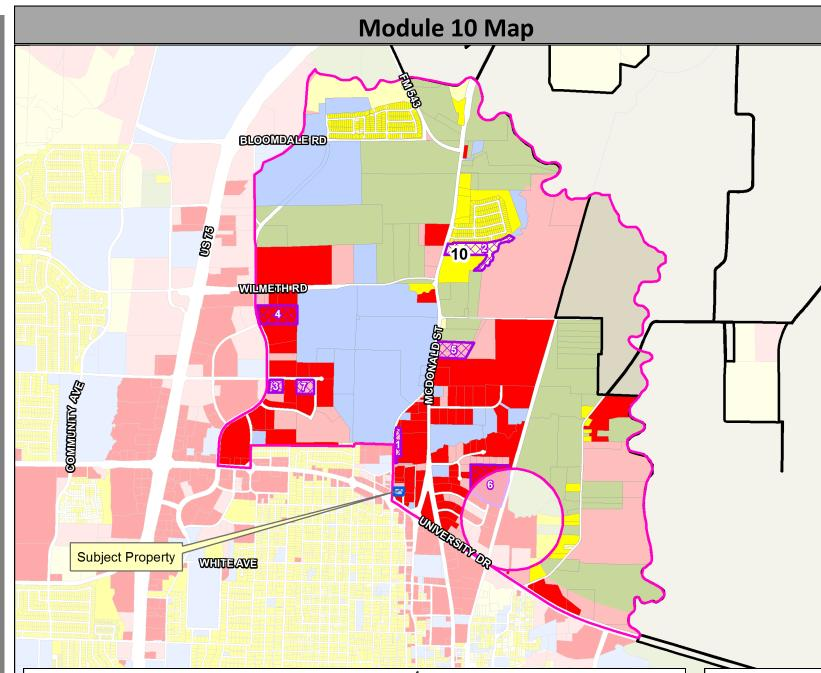
Land Use Summary

Below is a summary of existing and anticipated land uses for this module as of January 2015 based on information obtained from the Collin Central Appraisal District's certified tax roll in conjunction with approved zoning requests (for parcels currently undeveloped).

| | Acres |
|--|-----------------|
| Residential | 117.7 |
| 🗌 Vacant Residential | 55.1 |
| Total Residential | 172.8 (7.9%) |
| Non-Residential | 400.0 |
| Vacant Non-Residential | 393.5 |
| Total Non-Residential | 793.4 (36.2%) |
| Mixed-Use | 0.0 |
| 🗌 Vacant Mixed-Use | 0.0 |
| Total Mixed-Use ¹ | 0 (0%) |
| Institutional (non-taxable) | 427.1 |
| Total Institutional (non-taxable) | 427.1 (19.5%) |
| Agricultural/Undetermined | 611.9 |
| Total Agricultural/Undetermined ² | 611.9 (27.9%) |
| Total Acres (city limits only) | 2,005.3 (91.6%) |
| Extraterritorial Jurisdiction (ETJ) | 182.0 |
| Total Extraterritorial Jurisdiction ³ | 182.0 (8.3%) |
| Total Acres | 2,187.4 |
| | |

Module 10





| Approved Projects impacting Land Use of Tax Base (2015, 2016) | | | | |
|---|-------------|------------------------------|--|-------|
| Map ID | Case Number | Project | Project Description | Acres |
| 1 | 15-234SP | D&L Feed Store and Warehouse | Site plan for a storage facility and agricultural retail store & drive way | 2.92 |
| 2 | 15-281SP | McKinney North Multi-Family | Site plan for a multi-family development | 12.54 |
| 3 | 15-331SP | Caliber Collision | Site plan for auto repair and body shop | 2.72 |
| 4 | 16-080SP | Blount Fine Foods | Site plan for expansion of Blount Fine Foods | 11.17 |
| 5 | 16-098RP | Conley Commons | Record plat for 2 commercial lots | 8.26 |
| 6 | 16-125SP | Performance Food Group | Site plan for Performance Food Group expansion | 20.13 |
| 7 | 16-133SP | TPUSA | Site plan for a data center | 3.84 |
| 8 | 16-194Z | MRMH | Rezone fewer than 2 acres from ML to LI, generally for medical uses | 1.14 |

Approved Projects Impacting Land Use or Tax Base (2015, 2016)⁴

20.13 3.84 5 1.14

1. Mixed-Use land uses reflect those parcels for which zoning allows for residential and/or non-residential horizontal or vertically-integrated uses .

2. Agricultural/Undetermined land uses reflect those parcels with agricultural zoning for which no future use is currently defined.

3. Properties located in the ETJ are not included in the Land Use Summary and the Tax Base Summary because they fall outside of the city's land use and taxing jurisdiction.

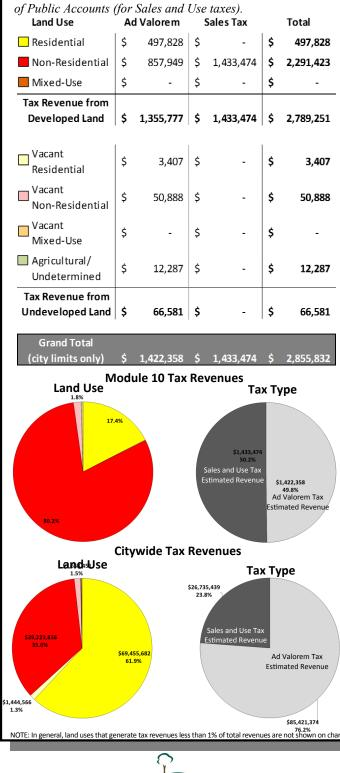
4. Zoning, site plan and record plat cases approved after the certified tax roll of January 1, 2015 and change land use and/or vacancy status. These cases are not included in the Land Use Summary or the Tax Base Summary.

5. Institutional (non-taxable) properties are not included in the Tax Base Summary because these properties do not generate taxes. Estimated tax revenues do not include any property exemptions, delinquencies, etc. and; therefore, may not reflect actual collection amounts.

DISCLAIMER: This map and information contained in it were developed exclusively for use by the City of McKinney. Any use or reliance on this map by anyone else is at that party's risk and without liability to the City of McKinney, its officials or employees for any discrepancies, errors or variances which may exist.

Tax Base Summary⁵

Based on the existing land uses in this module, below is a summary of the estimated tax revenues as of January 2015. These revenues are aggregated from Collin Central Appraisal District (for Ad Valorem taxes) and from the Texas Comptroller of Public Accounts (for Sales and Use taxes)



McKINNE

Planning Department

luiane by natur