


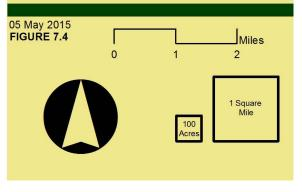
Section 7: Land Use Element

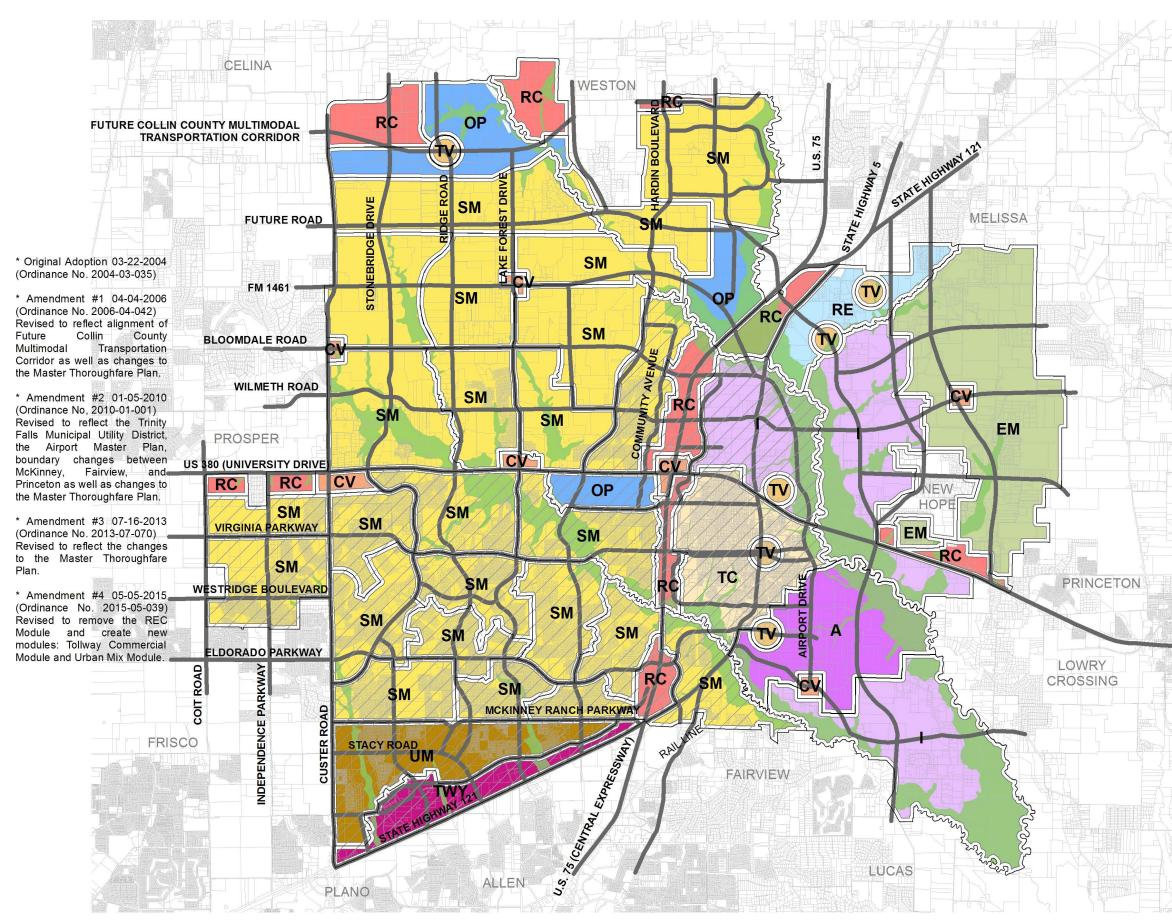
CITY OF MCKINNEY COMPREHENSIVE PLAN

FUTURE LAND USE PLAN

Legend	
	Existing and Future Thoroughfares
- Leven	= Rail Lines
-	
CUT	Floodplain JRE LAND USE MODULES
FUIL	Estate Mix
	Suburban Mix
	Urban Mix
	Town Center
	Transit Village (1/4 mile radius)
	Community Village
	Regional Commercial
	Tollway Commercial
	Regional Employment
	Office Park
	Industrial
	Airport Industrial
1///	Potential Commercial within the
	Residential Module
	(Based on Locational Criteria)
ANTICIPATED LAND USES / ZONING	
	Floodplain
	Golf Course
	Parks/Open Space
	Government/Schools
	Airport
	Heavy Manufacturing
	Light Manufacturing
	Commercial Historic
	Commercial
	Neighborhood Business
	Mixed Use
	Office
	Residential/Low Density
	Residential/Medium Density
	Residential/High Density
	Residential/Urban High Density







Section 7: Land Use Element



FUTURE LAND USE PLAN MODULE DIAGRAM

Legend

- +++ Rail Line
- Existing and Future Thoroughfares
- Floodplain

FUTURE LAND USE MODULES

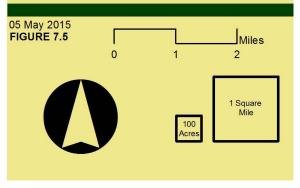
- EM Estate Mix
- SM Suburban Mix
- UM Urban Mix
- TC Town Center
- TV Transit Village
- CV Community Village
- RC Regional Commercial
- TWY Tollway Commercial
- RE Regional Employment
- OP Office Park
- A Industrial
- Airport Industrial

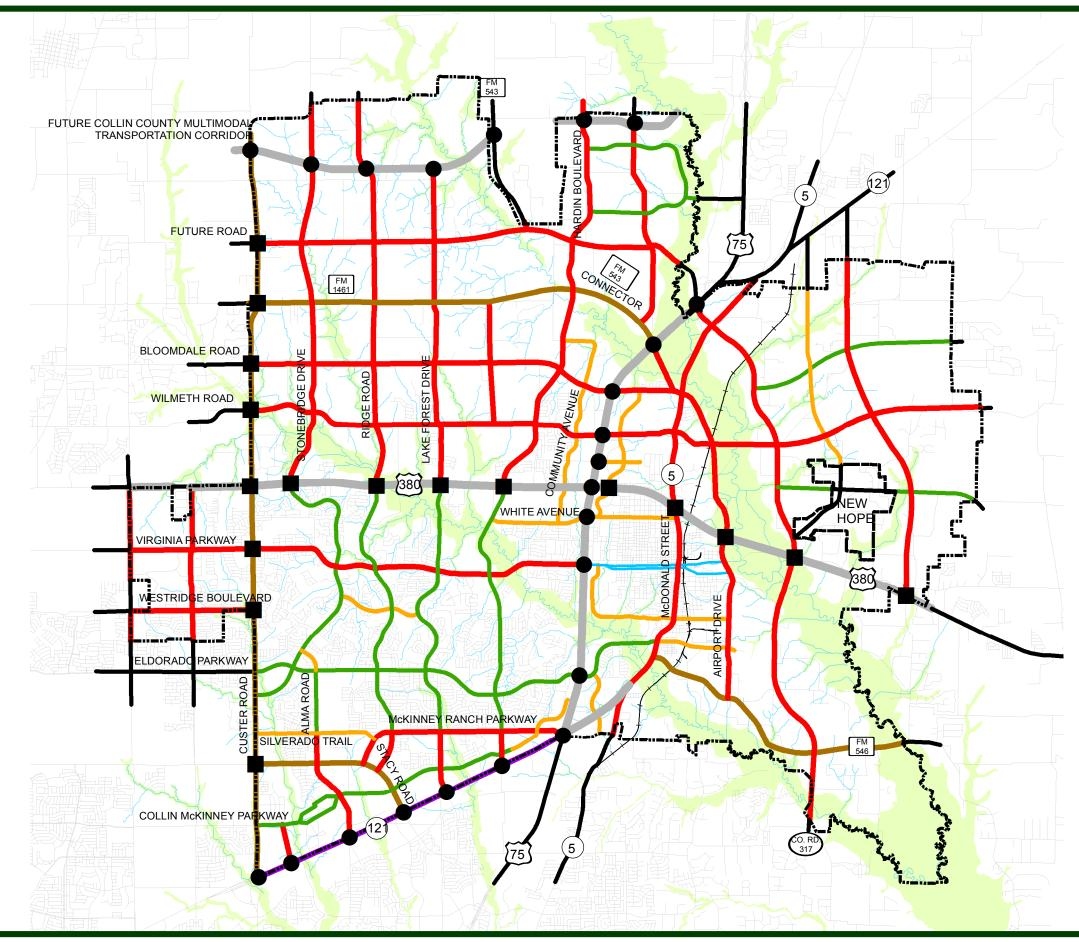
MODULE TYPE



Existing Modules Future Modules

Source: City of McKinney Planning Department Data





Section 8: Transportation Element

Disclaimer: The Master Thoroughfare Plan provides generalized locations for future thoroughfares. Alignments may shift as roads are engineered and designed to accomodate floodplain areas and to meet sound engineering and urban planning principles. The roadway lines shown on the plan are not precise (site specific) locations of future thoroughfares.



CITY OF MCKINNEY COMPREHENSIVE PLAN

MASTER **THOROUGHFARE PLAN**

High Capacity at Grade Intersections

Grade Separated Intersections

Extraterritorial Jurisdiction (ETJ)

+ Rail Lines

Floodplain

Roadway Classifications

- Major Regional Highway / Multi-Modal
- Tollway
- Principal Arterial 130' ROW (6 lanes)
- Major Arterial (6 lanes)
- Minor Arterial (4 lanes)

Greenway Arterial (4 lanes)

- Town Thoroughfare
- Road By Others
- * Original Adoption (Ordinance No. 2004-03-035)

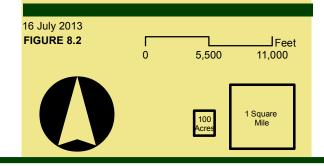
* Amendment #1 (Ordinance No. 2005-10-133) Revised to reflect changes to Ridge Road and Stonebridge Drive north of Bloomdale Road.

* Amendment #2 (Ordinance No. 2010-01-001) Revised to reflect actual alignments of recently built roads, the Future Collin County Multimodal Transportation Corridor alignment, the Trinity Falls Municipal Utility District, assorted roadway classification changes, and boundary changes between McKinney, Fairview and Princeton.

* Amendment #3 (Ordinance No. 2012-11-160) Revised to reflect new Custer Rd. /Wilmeth Rd. Alignment.

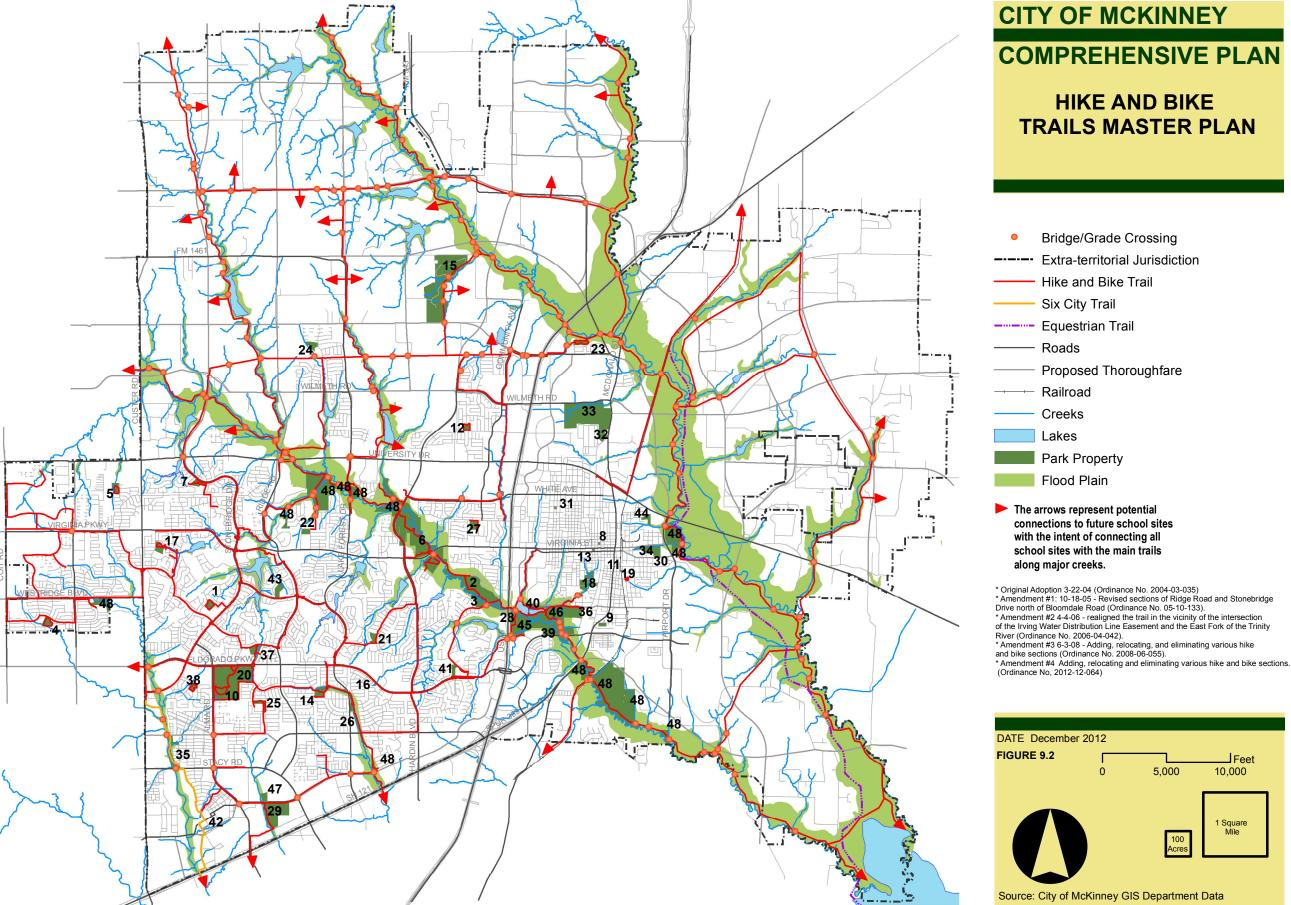
* Amendment #4 (Ordinance No. 2013-07-070) Revised to reflect actual alignments of recently built roads, the Future Collin County Multimodal Transportation Corridor alignment, the Trinity Falls Municipal Utility District, Custer Rd. north of U.S. 380, Stonebridge Dr. north of U.S. 380, Hardin Blvd. north of U.S. 380, FM 546, and assorted roadway classification changes.

Source: City of McKinney GIS Department Data



PARKS AND FACILITIES

- 1. A. Hardy Eubanks, Jr. Park
- 2. Al Ruschhaupt Soccer Complex
- 3. Alex Clark Disc Golf Course
- 4. Ash Woods Park
- 5. Aviator Park
- 6. Bonnie Wenk Park
- Carey Cox Memorial Park
- 8. Central Park
- 9. Cottonwood Park
- 10. The Courts at Gabe Nesbitt
- 11. Day Labor Plaza
- 12. Dr. Charles B. McKissick Park
- 13. Dr. Glenn Mitchell Memorial Park
- 14. E.A. Randles Park
- 15. Erwin Park
- 16. Ezra Lee (Tinker) Taylor Park
- 17. Falcon Creek Park
- 18. Finch Park
- 19. Fitzhugh Park
- 20. Gabe Nesbitt Community Park
- 21. Hill Top Park
- 22. Horizon Park
- 23. Inspiration Park
- 24. Jim Ledbetter Park
- 25. John M. Whisenant Park
- 26. Katherine B. Winniford Park
- 27. Mary Will Craig Park
- 28. McKinney Community Center
- 29. McKinney Soccer Complex @ Craig Ranch
- 30. Mouzon Ball Fields
- 31. Murphy Park
- 32. North Park & Juanita Maxfield Swimming Pool
- 33. Oak Hollow Golf Course
- 34. Old Settlers Park & Recreation Center
- 35. Rowlett Creek Park
- 36. Senior Recreation Center
- 37. Serenity Park
- 38. Tom Allen Jr. Park
- 39. Towne Lake Disc Golf
- 40. Towne Lake Park
- 41. Valley Creek Park
- 42. Veterans Memorial Park
- 43. W. B. Finney Park
- 44. Wattley Park
- 45. Wilson Creek Nature Trail
- 46. Wilson Creek Softball Complex 47. World Collection of Crape Myrtles
- 48. Undeveloped/Open Space





Disclaimer: The Hike and Bike Trails Master Plan provides generalized locations for future hike and bike trails. These alignments have not been designed or engineered and may shift based upon final design. 152