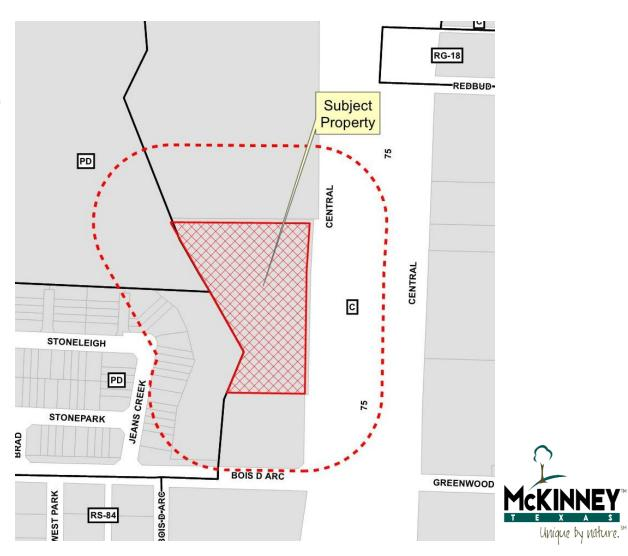
Public Storage Specific Use Permit

17-012SUP



Location Map

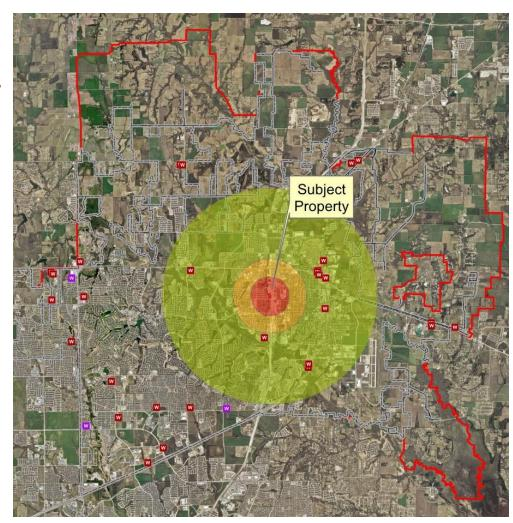


Aerial Exhibit





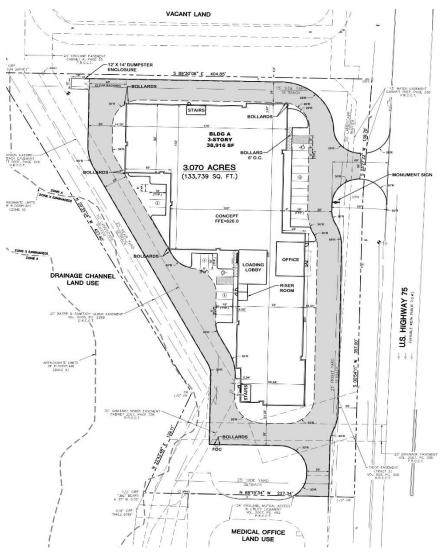
3-Mile Buffer





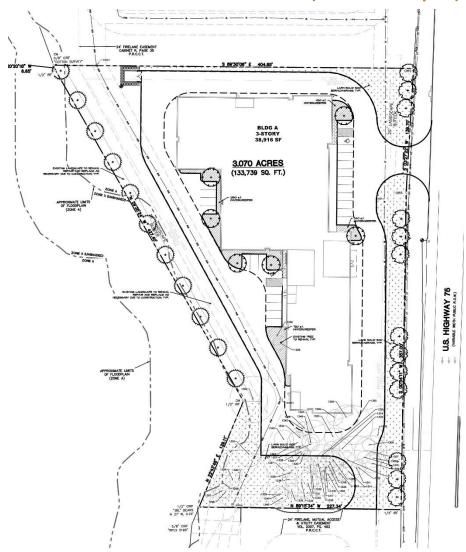


Proposed Specific Use Permit Exhibit





Proposed Specific Use Permit Exhibit (Landscape)





Proposed Elevations (Informational Only)



SOUTH ELEVATION 7,925 SF FACADE 989 SF ORANGE (12%)



EAST ELEVATION 14,257 SF FACADE 2,861 SF ORANGE (20%)



WEST ELEVATION

13,997 SF FACADE 253 SF ORANGE (2%



