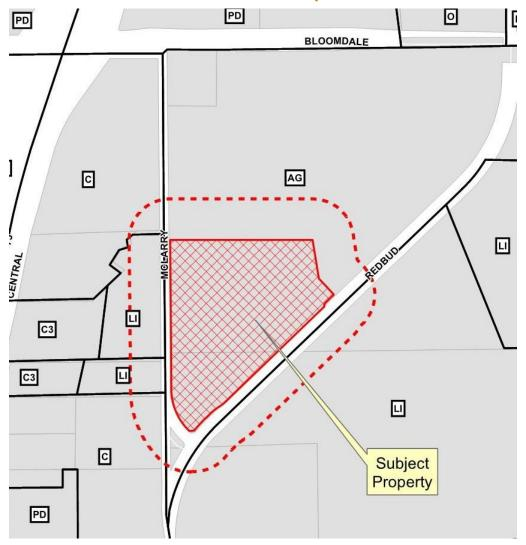
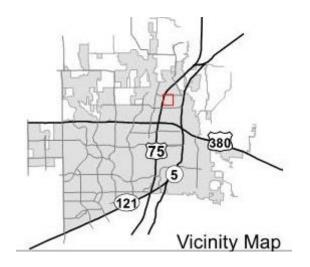
Redbud Pump Station Specific Use Permit and Site Plan

17-125SUP



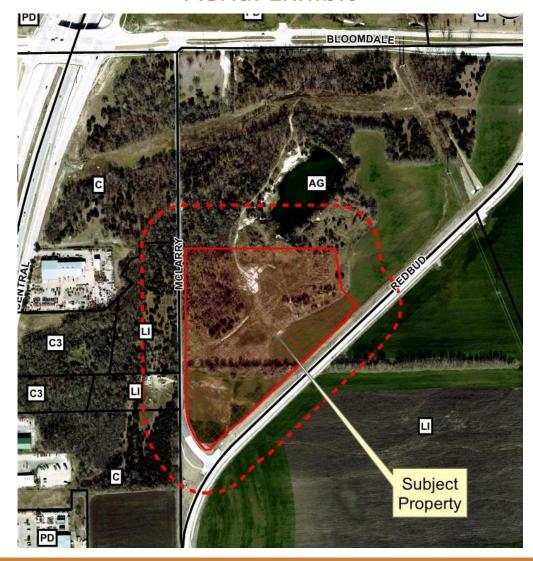
Location Map

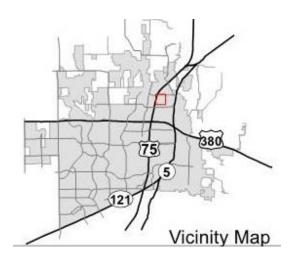






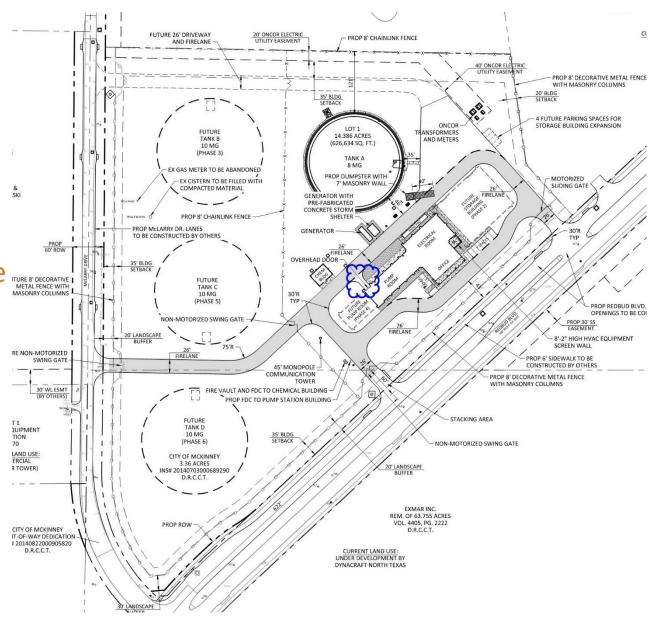
Aerial Exhibit





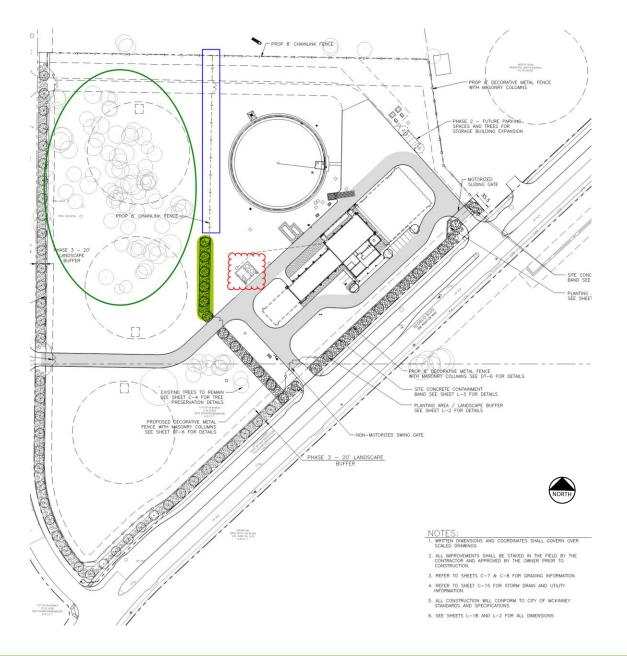






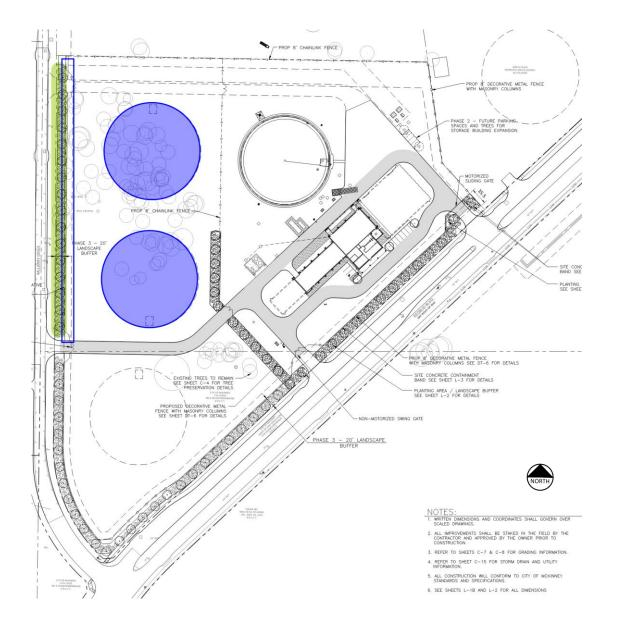


Proposed Landscape Plan





Proposed Future Phases



Existing Trees on Site







