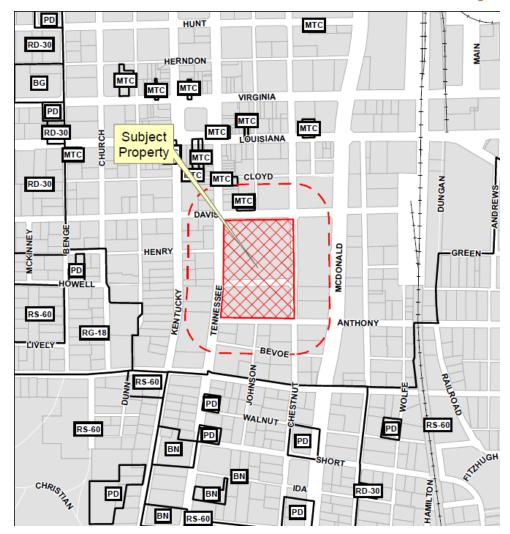
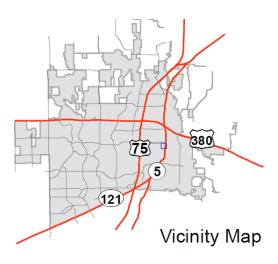
Davis at the Square Façade Plan

16-166FR



Location Map

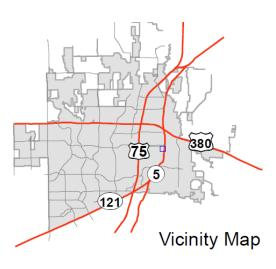






Aerial Exhibit







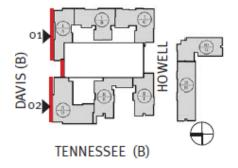
Proposed Elevations





BLOCK A NORTH ELEVATION (DAVIS ST)

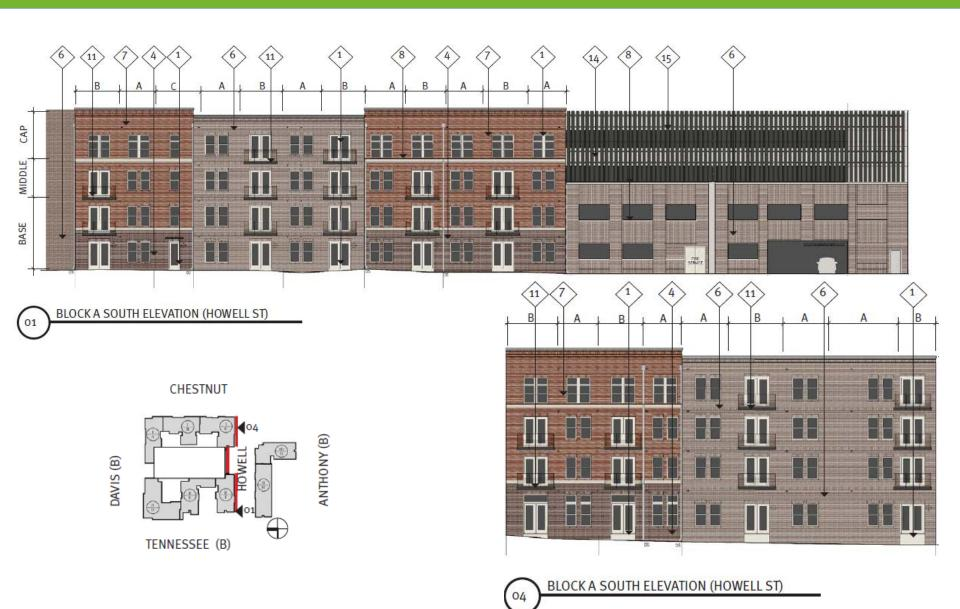
CHESTNUT



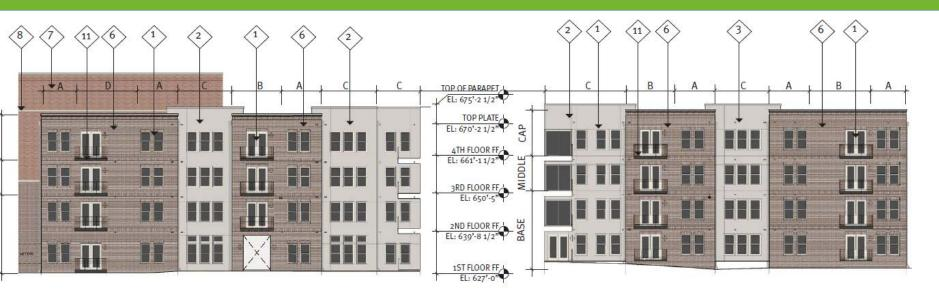


EL: 617.77

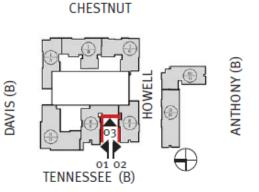
BLOCK A NORTH ELEVATION (DAVIS ST)



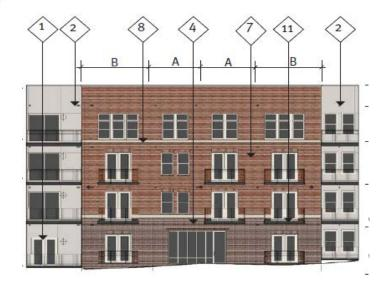




BLOCK A SOUTH POOL COURTYARD ELEVATION



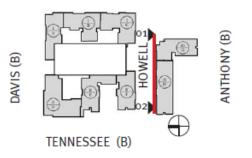
BLOCK A NORTH POOL COURTYARD ELEVATION













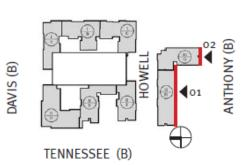
BLOCK B NORTH ELEVATION (HOWELL ST)



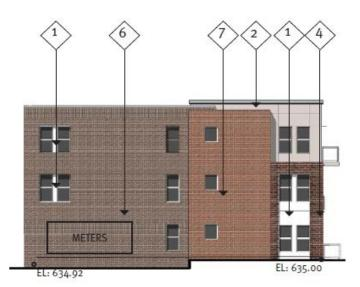




BLOCK B SOUTH ELEVATION (ANTHONY ST)



CHESTNUT



BLOCK B SOUTH ELEVATION (ANTHONY ST)