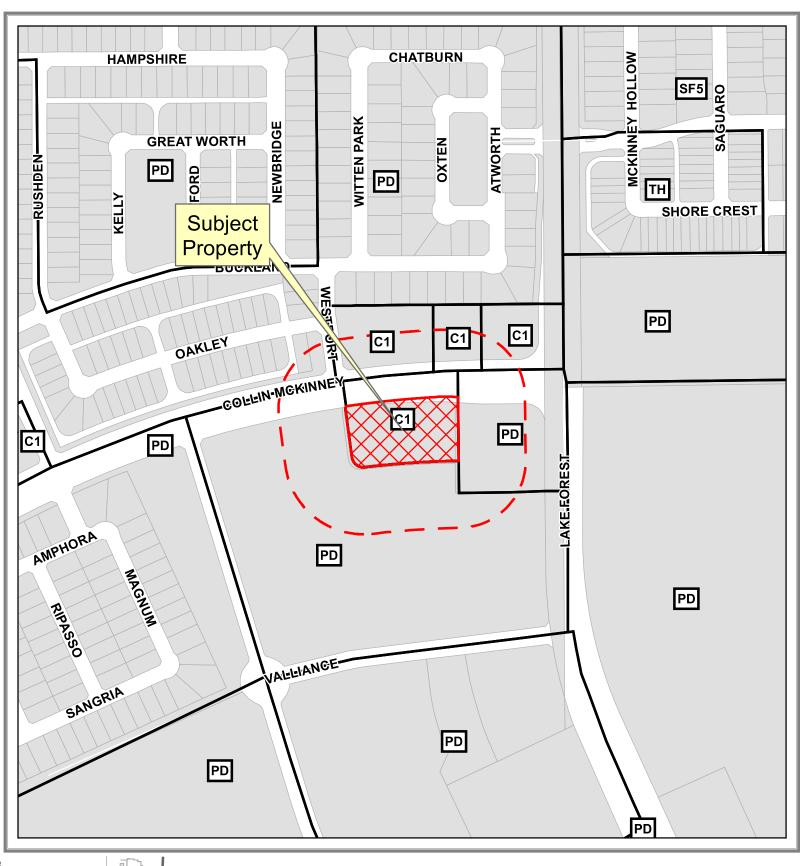
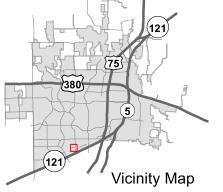
EXHIBIT A

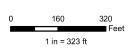




Notification Map

18-0003SUP





DISCLAIMER: This map and information contained in it were developed exclusively for use by the City of McKinney. Any use or reliance on this map by anyone else is at that party's risk and without liability to the City of McKinney, its officials or employers for any discrepancies, errors, or variances which may exist.



EXHIBIT B

LEGAL DESCRIPTION LOT 1, BLOCK A SHOPS AT LAKE FOREST MCKINNEY, COLLIN COUNTY, TEXAS

Being a lot in the Oliver Hedgecove Survey, Abstract 392, said lot being all of Lot 1, Block A, Heights at Lake Forest Addition, an Addition to the City of McKinney, Collin County, Texas, according to the plat thereof recorded in Document No. 20130912010002770, Official Public Records of Collin County, Texas and being more particularly described as follows:

BEGINNING at an "x" cut at the northwest corner of said Lot 1, said point being in the south right-of-way line of Collin McKinney Parkway, a 120' right-of-way, said point also being a point for corner in Lot 2 of said Heights of Lake Forest Addition;

THENCE along a curve to the right following the common line of said Lot 1 and said Collin McKinney Parkway through a central angle of 05°01'49", having a radius of 3440.00 feet, and a chord bearing and distance of North 84°08'54" East, 301.92 feet and an arc length of 302.02 feet to ½" iron rod set and having a cap stamped "A.S.C.", said point being the start of a curve to the right;

THENCE along said curve to the right following the said common line of said Lot 1 and said south right-of-way line of Collin McKinney Parkway through a central angle of 07°26'03" having a radius of 586.00 feet, and a chord bearing and distance of South 89°37'10" East, 75.98 feet and an arc length of 76.03 feet to ½" iron rod set and having a cap stamped "A.S.C.", said point being the northwest corner of a called 2.616 acre tract of land described in deed to Racetrac Petroleum, Inc. recorded in Document Number 20070420000533670 of the Official Public Records of Collin County, Texas;

THENCE leaving said common line of said Lot 1 and said south right-of-way of Collin McKinney Parkway, following the common line of said Lot 1 and said Racetrac Petroleum tract, South 0°36'18" East, a distance of 214.62 feet to an "X" found, said point being a point for corner in said Lot 2 of said Heights of Lake Forest Addition, and said point being the start of a non-tangent curve to the left;

THENCE leaving said common line of said Lot 1 and said Racetrac Petroleum tract and following the common line of said Lot 1 and said Lot 2, through said non-tangent curve to the left through a central angle of 05°36'34" having a radius of 3225.49 feet, and a chord bearing and distance of South 86°08'28" West, 315.66 feet and an arc length of 315.79 feet to an "X" found, said point being the start of a curve to the right;

THENCE following the said common line of said Lot 1 and said Lot 2, through said curve to the right through a central angle of 89°05'15" having a radius of 40.00 feet, and a chord bearing and distance of North 52°07'11" West, 56.12 feet and an arc length of 62.19 feet to an "X" found;

EXHIBIT B

THENCE following the said common line of said Lot 1 and said Lot 2, North 07°34'33" West, a distance of 158.37 feet to an "X" found, said point being the start of a curve to the right;

THENCE following the said common line of said Lot 1 and said Lot 2, through said curve to the right through a central angle of 27°24'40" having a radius of 30.00 feet, and a chord bearing and distance of North 06°07'47East, 14.22 feet and an arc length of 14.35 feet to the POINT OF BEGINNING and containing 78,801 square feet or 1.809 acres of land more or less.

EXHIBIT C

