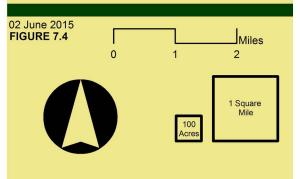


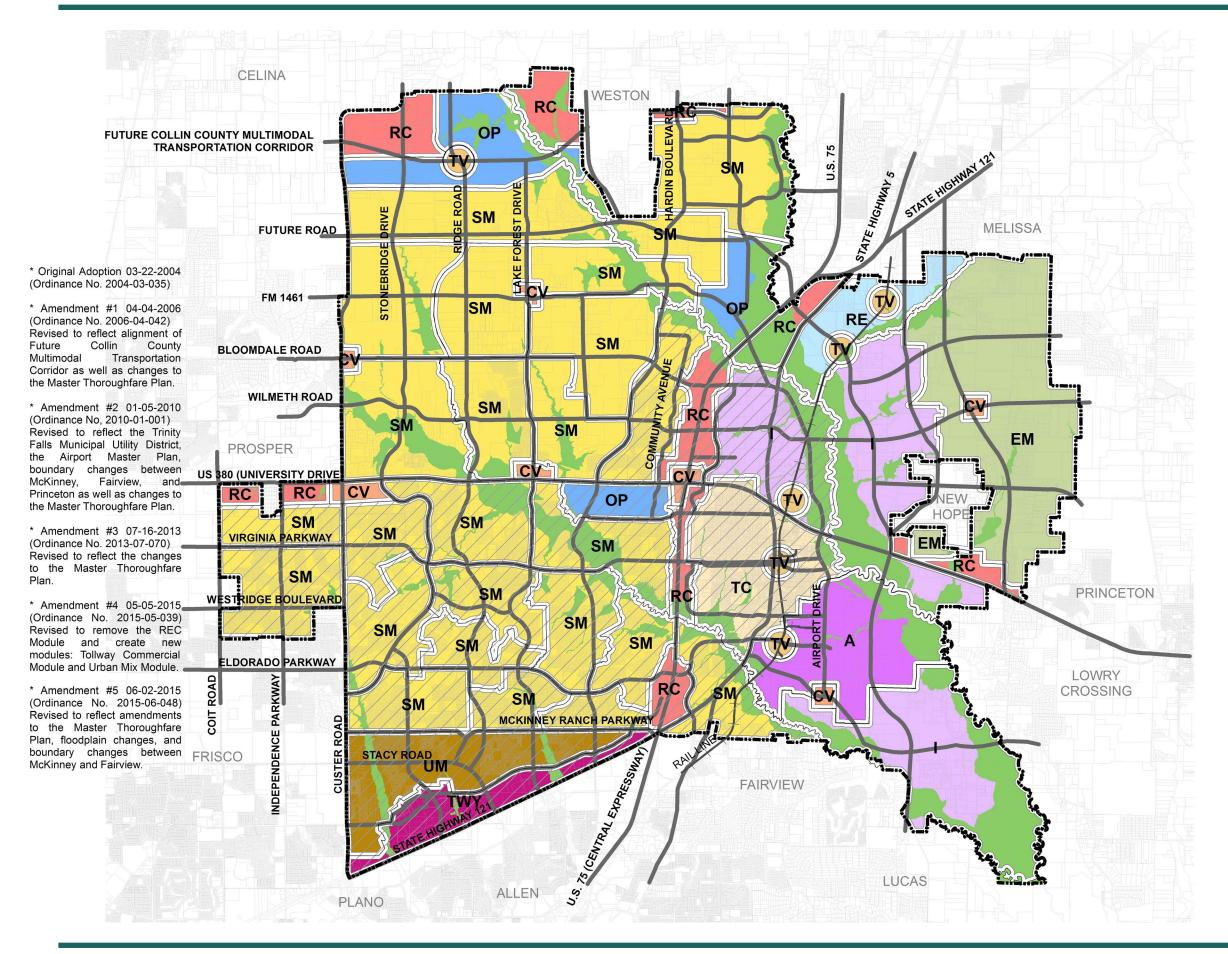
CITY OF MCKINNEY COMPREHENSIVE PLAN FUTURE LAND USE PLAN





Section 7: Land Use Element





CITY OF MCKINNEY COMPREHENSIVE PLAN

FUTURE LAND USE PLAN MODULE DIAGRAM

Legend

+++ Rail Line

Existing and Future Thoroughfares

Floodplain

Extraterritorial Jurisdiction (ETJ)

FUTURE LAND USE MODULES

EM Estate Mix

SM Suburban Mix

UM Urban Mix

TC Town Center

TV Transit Village

CV Community Village

RC Regional Commercial

TWY Tollway Commercial

RE Regional Employment

OP Office Park

Industrial

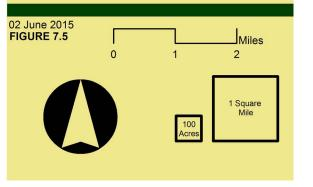
Al Airport Industrial

MODULE TYPE

Existing Modules

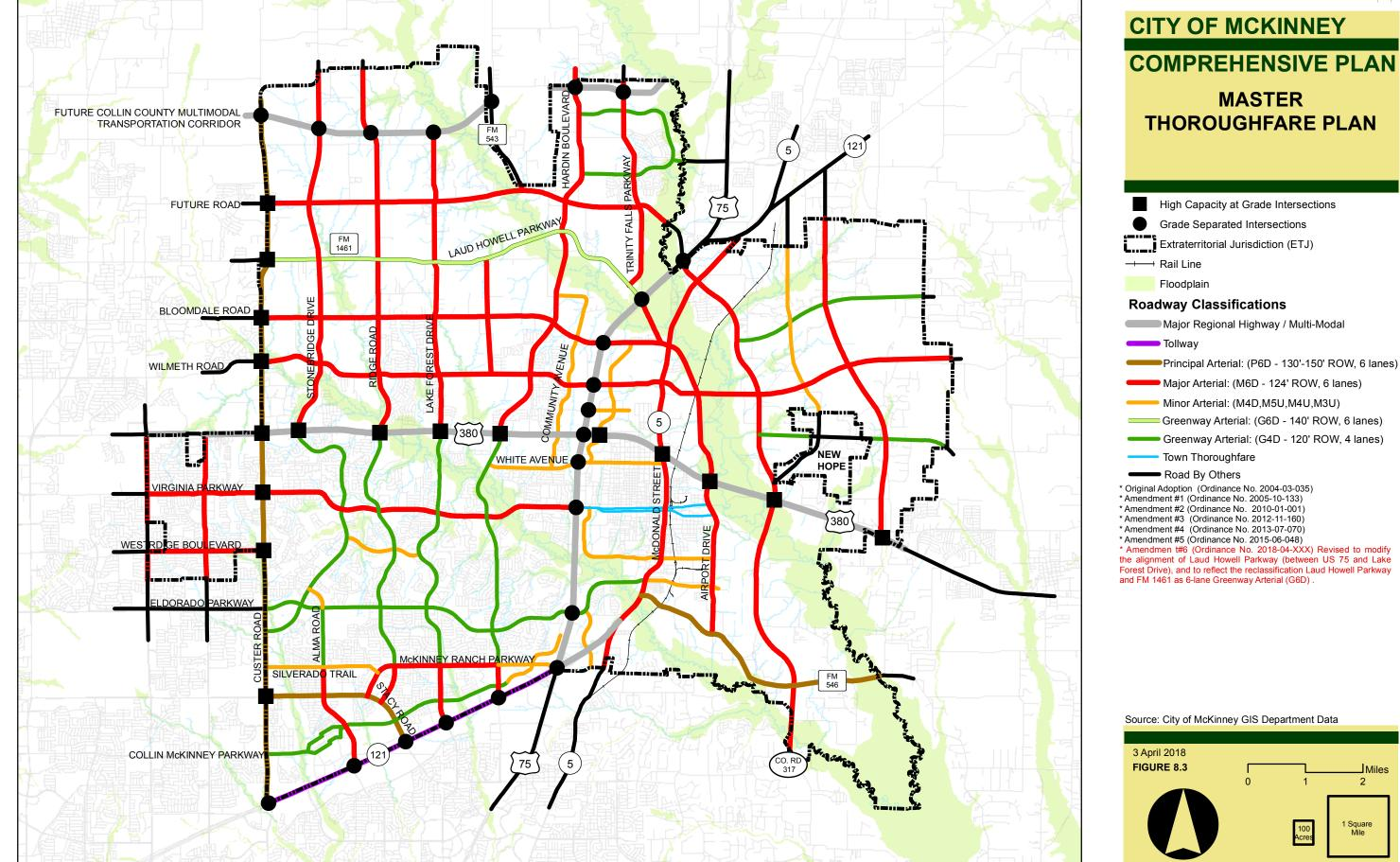
Future Modules

Source: City of McKinney Planning Department Data

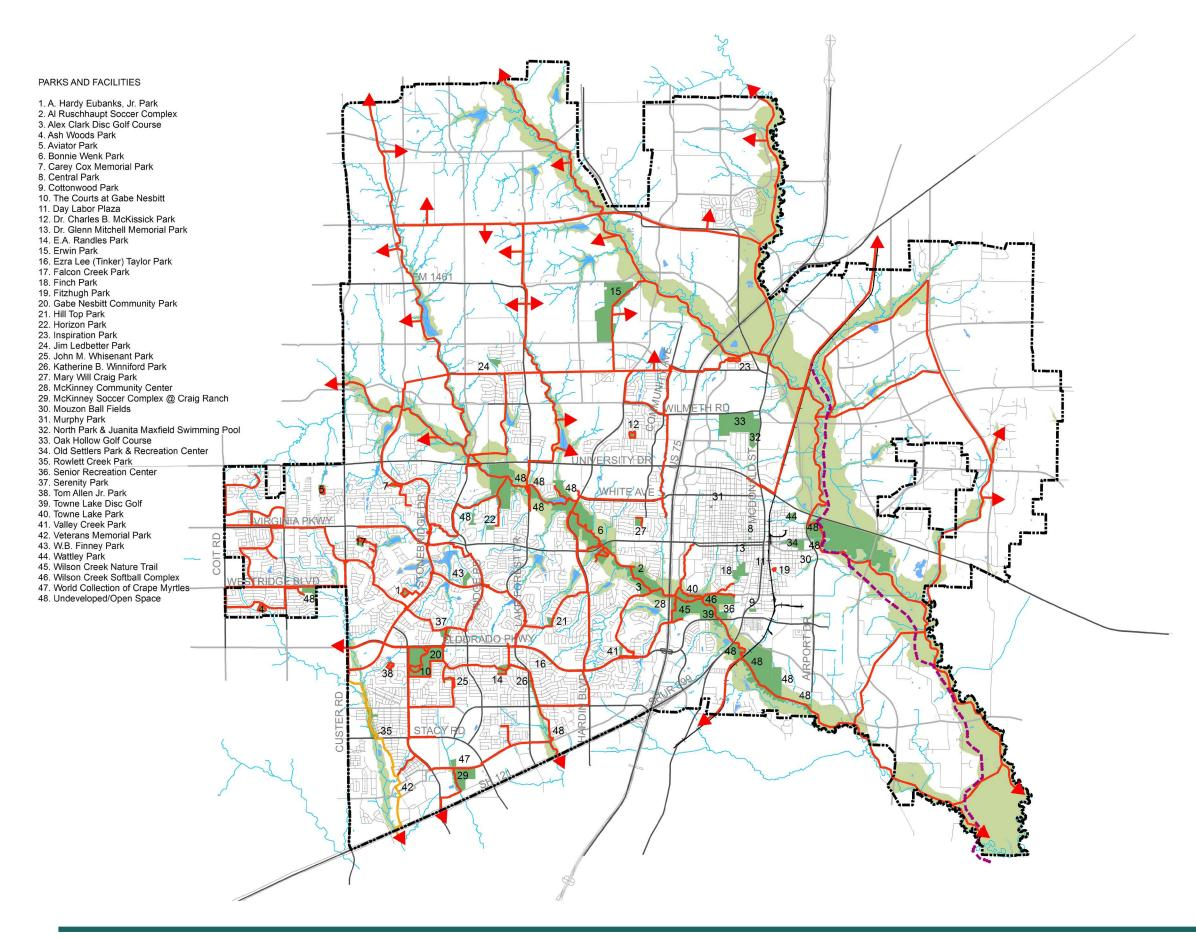


Section 7: Land Use Element










CITY OF MCKINNEY COMPREHENSIVE PLAN HIKE AND BIKE TRAILS MASTER PLAN



The arrows represent potential connections to future school sites with the intent of connecting all school sites with the main trails along major creeks.

Original Adoption 03-22-04 (Ordinance No. 2004-03-035)

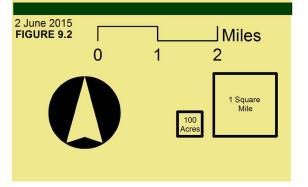
*Amendment #1: 10-18-05 (Ordinance No.05-10-133) Revised sections of Ridge Road and Stonebridge Drive north of Bloomdale Road.

*Amendment #2: 04-04-06 (Ordinance No. 2006-04-042) Realigned the trail in the vicinity of the intersection of the Irving Water Distribution Line Easement and the East Fork of the Trinity River

*Amendment #3: 06-03-08 (Ordinance No. 2008-06-055) Adding, relocating, and eliminating various hike and bike sections.

*Amendment #4: 06-02-15 (Ordinance No. 2015-06-048) Adding, relocating and eliminating various hike and bike sections, updating floodplain changes, removing Bridge/Grade crossings designations, boundary changes between McKinney and Fairview, and updating the Master Thoroughfare Plan.

Source: City of McKinney Planning Department Data



Section 9: Parks, Recreation and Open Space Element