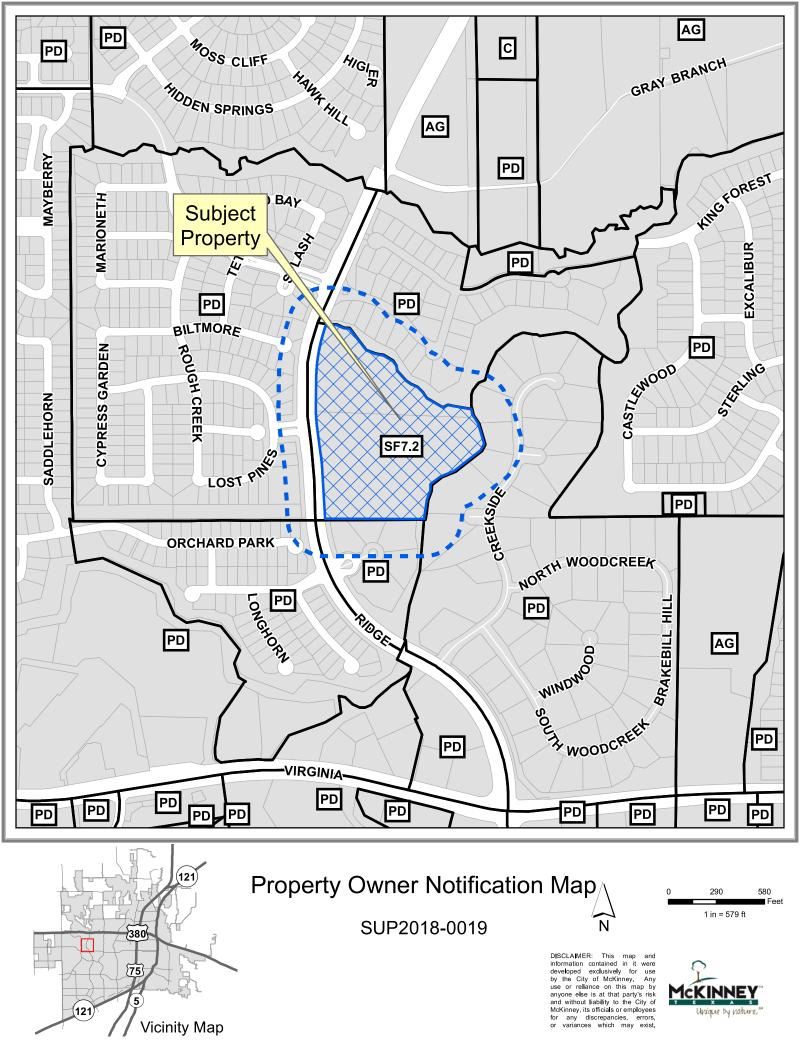
Exhibit A



ment Path: C:\Users\dsoto\Desktop\Planning

Paradiso Valle Metes & Bounds Description

WHEREAS PVM GROUP LLC, is the owner of that certain tract of land situated in the Strashly B. Searcy Survey, Abstract No. 818, City of McKinney, Collin County, Texas and being all of a called 6.030-acre tract of land described in a Special Warranty Deed to PVM Group LLC, recorded in Instrument No. 20180808000995310 and all of a called 11.609-acre tract of land described in Special Warranty Deed to PVM Group LLC, recorded in Instrument No. 20180808000995320, both of the Official Public Records of Collin County, Texas, and being more particularly described by metes and bounds as follows:

BEGINNING at a 5/8-inch iron rod with a yellow plastic cap, illegible, found for the southwest corner of said 11.609-acre tract and the northwest corner of Altamura Estates, an addition to the City of McKinney, Texas, according to the Record Plat, recorded in Volume 2016, Page 325 of the Plat Records of Collin County, Texas, same also being on the easterly right of way line of Ridge Road, a called 120' wide right of way, as described in a deed to the City of McKinney, recorded in Instrument No. 2010040600032720 of the Official Public Records of Collin County, Texas;

THENCE North 03°12'42" West, along the westerly line of said 11.609-acre tract and the easterly right of way line of said Ridge Road, a distance of 295.13 feet to a drill hole found at the beginning of a tangent curve to the left having a central angle of 04°38'22", a radius of 1160.00 feet, a chord bearing and distance of North 05°31'53" West, 93.90 feet;

THENCE in a northwesterly direction, continuing along the westerly line of said 11.609acre tract and the easterly right of way line of said Ridge Road, with said curve to the left, an arc distance of 93.93 feet to a 1/2-inch iron rod with a yellow plastic cap, stamped "G&A" found for corner;

THENCE North 07°51'04" West, continuing along the westerly line of said 11.609-acre tract and the easterly right of way line of said Ridge Road, a distance of 146.58 feet to a 1/2-inch iron rod with a yellow plastic cap, stamped "G&A" found at the beginning of a tangent curve to the right having a central angle of 08°36'04", a radius of 1040.00 feet, a chord bearing and distance of North 03°33'02" West, 155.98 feet;

THENCE in a northwesterly direction, continuing along the westerly line of said 11.609acre tract and the easterly right of way line of said Ridge Road, passing the northwesterly corner of said 11.609-acre tract and the southwesterly corner of aforesaid 6.030-acre tract, with said curve to the right, an arc distance of 156.12 feet to a 1/2-inch iron rod with a yellow plastic cap, stamped "G&A" found for corner;

THENCE North 00°45'00" East, continuing along the westerly line of said 6.030-acre tract and the easterly right of way line of said Ridge Road, a distance of 155.91 feet to a 1/2-

inch iron rod with a blue plastic cap, stamped "KCI 10194365" found at the beginning of a tangent curve to the right having a central angle of 19°14'23", a radius of 990.00 feet, a chord bearing and distance of North 10°22'11" East, 330.88 feet;

THENCE in a northeasterly direction, continuing along the westerly line of said 6.030acre tract and the easterly right of way line of said Ridge Road, with said curve to the right, an arc distance of 332.44 feet to a 5/8-inch iron rod with a yellow plastic cap, stamped "DAA" found for the northwest corner of said 6.030-acre tract, same being the southwest corner of Emerald Heights, an addition to the City of McKinney, Texas, according to the Record Plat, recorded in Volume 2018, Page 237 of the Plat Records of Collin County, Texas;

THENCE in an easterly direction, departing the easterly right of way line of said Ridge Road, along the northerly line of said 6.030-acre tract and the southerly line of said Emerald Heights, the following:

South 89°13'25" East, a distance of 64.98 feet to a point for corner, from which a found 1/2-inch iron rod with a blue plastic cap, stamped "KCI 10194365", bears North 31°20' West, 0.26 feet;

South 66°23'38" East, a distance of 46.90 feet to a point for corner, from which a found 1/2-inch iron rod with a blue plastic cap, stamped "KCI 10194365", bears North 29°58' West, 0.23 feet;

South 85°48'47" East, a distance of 33.70 feet to a point for corner, from which a found 1/2-inch iron rod with a blue plastic cap, stamped "KCI 10194365", bears North 16°13' West, 0.24 feet;

South 37°37'00" East, a distance of 166.92 feet to a point for corner;

South 68°56'01" East, a distance of 55.26 feet to a point for corner, from which a found 1/2-inch iron rod with a blue plastic cap, stamped "KCI 10194365", bears North 11°56' East, 0.27 feet;

South 78°54'34" East, a distance of 52.56 feet to a point for corner, from which a found 1/2-inch iron rod with a blue plastic cap, stamped "KCI 10194365", bears North 18°48' East, 0.32 feet;

South 59°24'09" East, a distance of 67.46 feet to a point for corner, from which a found 1/2-inch iron rod with a blue plastic cap, stamped "KCI 10194365", bears North 20°33' East, 0.41 feet;

South 35°03'34" East, a distance of 35.88 feet to a point for corner, from which a found 1/2-inch iron rod bears North 22°22' East, 0.45 feet;

South 6°02'14" East, a distance of 30.12 feet to a point for corner, from which a found 1/2-inch iron rod bears North 00°35' East, 0.33 feet;

South 42°28'27" East, a distance of 83.46 feet to a point for corner, from which a found 1/2-inch iron rod bears North 17°35' East, 0.39 feet;

South 55°46'49" East, a distance of 31.62 feet to a point for corner, from which a found 1/2-inch iron rod bears North 01°57' East, 0.65 feet;

South 67°02'59" East, a distance of 46.18 feet to a point for corner; South 43°43'58" East, a distance of 45.53 feet to a point for corner; South 33°39'40" East, a distance of 41.48 feet to a point for corner; South 60°13'05" East, a distance of 113.40 feet to a point for corner, from which a found 1/2-inch iron rod bears North 24°17' East, 0.69 feet; North 64°34'27" East, a distance of 33.52 feet to a point for corner, from which a found 1/2-inch iron rod bears North 17°30' East, 0.44 feet; South 80°29'05" East, a distance of 142.08 feet to the northeast corner of said 6.030-acre tract and the southeast corner of said Emerald Heights, same being on the westerly line of Stonebridge Estates Phase III, an addition to the City of McKinney, Texas, according to the Record Plat, recorded in Cabinet M, Page 300 of the Plat Records of Collin County, Texas;

THENCE South 12°54'12" East, along the easterly line of said 6.030-acre tract and the westerly line of said Stonebridge Estates Phase III, a distance of 32.47 feet to a point for corner;

THENCE South 32°37'33" East, continuing along the easterly line of said 6.030-acre tract and the westerly line of said Stonebridge Estates Phase III, passing the east common corner of said 6.030-acre tract and aforesaid 11.609-acre tract, continuing along the easterly line of said 11.609-acre tract, a distance of 63.77 feet to a point for corner;

THENCE South 16°15'02" East, continuing along the easterly line of said 11.609-acre tract and the westerly line of said Stonebridge Estates Phase III, a distance of 129.59 feet to a point for corner;

THENCE South 27°53'23" West, continuing along the easterly line of said 11.609-acre tract and the westerly line of said Stonebridge Estates Phase III, a distance of 43.81 feet to a point for corner;

THENCE South 52°16'25" West, continuing along the easterly line of said 11.609-acre tract and the westerly line of said Stonebridge Estates Phase III, passing the westerly common corner of said Stonebridge Estates Phase III and Stonebridge Estates Phase I, an addition to the City of McKinney, Texas, according to the Record Plat, recorded in Cabinet I, Page 469 of the Plat Records of Collin County, Texas, continuing along the westerly line of said Stonebridge Estates Phase I, a distance of 203.39 feet to a 1/2-inch, disturbed, iron rod found for corner;

THENCE South 67°02'19" West, continuing along the easterly line of said 11.609-acre tract and the westerly line of said Stonebridge Estates Phase I, a distance of 87.77 feet to a 1/2-inch, disturbed, iron rod found for corner;

THENCE South 53°07'00" West, continuing along the easterly line of said 11.609-acre tract and the westerly line of said Stonebridge Estates Phase I, a distance of 76.96 feet to a 60-d nail found for corner;

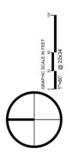
THENCE South 02°53'14" West, continuing along the easterly line of said 11.609-acre tract and the westerly line of said Stonebridge Estates Phase I, a distance of 36.03 feet to a point for corner;

THENCE South 19°57'40" West, continuing along the easterly line of said 11.609-acre tract and the westerly line of said Stonebridge Estates Phase I, a distance of 62.20 feet to a point for corner;

THENCE South 08°01'38" West, continuing along the easterly line of said 11.609-acre tract and the westerly line of said Stonebridge Estates Phase I, a distance of 115.80 feet to the southeast corner of said 11.609-acre tract, same being the northeast corner of aforesaid Altamura Estates;

THENCE North 89°58'26" West, along the southerly line of said 11.609-acre tract and the northerly line of said Altamura Estates, a distance of 598.02 feet to the **POINT OF BEGINNING** and containing 17.6385 acres (768,334 square feet) of land, more or less.

Exhibit C






ENGINEER / SURVEYOR Kimby-Your and Asociates (Kimby-Your and Asociates 13455 Noel Read. Sule 700 Ballas, 1X 75240 Dallas, 1X 770-1300 Contect Matthew Denwald, PE State of Texas Registration No. F-928 Kimley >>> Horn



Exhibit D





Janadiso Valle Stonebridge Ranch McKinney Texas Conceptual Entryway