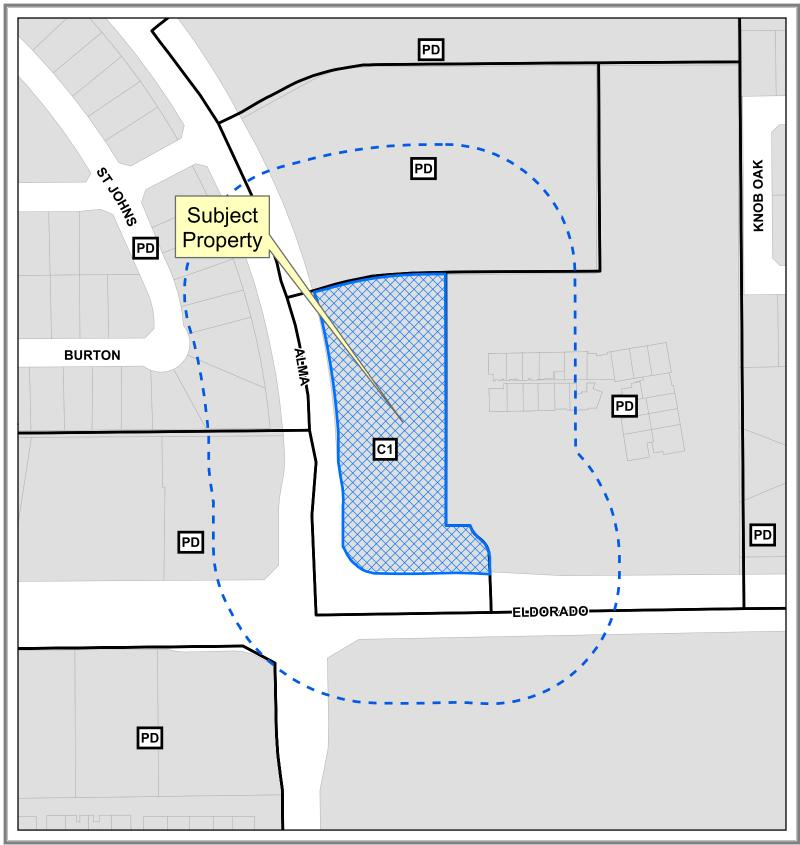
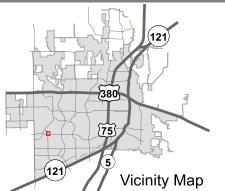

## Exhibit A






Property Owner Notification Map

SUP2019-0004







## Exhibit B

**BEING** a tract of land situated in the J. Magner Survey, Abstract No. 624, City of McKinney, Collin County, Texas, and being all of Lot 1R2, Block A, Parcel 905 Addition, according to the plat thereof recorded in Volume 2016, Page 10, Map Records of Collin County, Texas, and being more particularly described as follows:

**BEGINNING** at the westerly, southwest corner of said Lot 1R2, same being the intersection of the northerly right-of-way line of Eldorado Parkway, as created in Parcel 905, Lots 1 and 2, Block A, an addition to the City of McKinney, Texas, according to the Record Plat, recorded in Volume 2009, Page 436, Map Records of Collin County, Texas, with the easterly right-of-way line of Alma Road, a variable width right-of-way, as created in Cabinet L, Page 549, Map Records of Collin County, Texas;

**THENCE** along the westerly line of said Lot 1R2, and the easterly right-of-way line of said Alma Road, the following:

North 00°01'16" West, a distance of 60.71 feet to a 1/2-inch iron rod with a cap found for corner at the beginning of a tangent curve to the left having a central angle of 11°06'55", a radius of 214.00 feet, a chord bearing and distance of North 05°34'44" West, 41.45 feet:

In a northwesterly direction, with said curve to the left, an arc distance of 41.52 feet to a 1/2-inch iron rod with a cap found for corner at the end of said curve;

North 11°08'11" West, a distance of 30.19 feet to a 1/2-inch iron rod with a cap found for corner at the beginning of a tangent curve to the right having a central angle of 8°44'13", a radius of 186.00 feet, a chord bearing and distance of North 06°46'04" West, 28.34 feet;

In a northwesterly direction, with said curve to the right, an arc distance of 28.36 feet to a 1/2-inch iron rod with a cap found for corner at the beginning of a reverse curve to the left having a central angle of 12°12'07", a radius of 1350.00 feet, a chord bearing and distance of North 08°30'01" West, 286.96 feet;

In a northwesterly direction, with said curve to the left, an arc distance of 287.50 feet to a 5/8-inch iron rod with a cap stamped "KHA" set for corner at the western-most northwest corner of said Lot 1R2, common to the southwest corner of Lot 2, Block A, Parcel 905 Addition, according to the plat thereof recorded in Volume 2009, Page 456, said Map Records of Collin County, Texas;

**THENCE** along a northerly line of said Lot 1R2, and the southerly line of said Lot 2, the following:

North 75°23'55" East, a distance of 40.74 feet to the beginning of a tangent curve to the right having a central angle of 14°36'28", a radius of 600.00 feet, a chord bearing and distance of North 82°42'09" East. 152.56 feet:

In a northeasterly direction, with said curve to the right, an arc distance of 152.97 feet to the end of said curve;

South 89°59'37" East, a distance of 43.18 feet to a MAG nail set for the northeast corner of said Lot 1R2, same being the westerly, northwest corner of Lot 1R1, Block A of said

## Exhibit B

Parcel 905 Addition, recorded in Volume 2016, Page 10, Map Records of Collin County, Texas;

**THENCE** in a southerly direction, along the easterly line of said Lot 1R2, and the westerly line of said Lot 1R1, the following:

South 00°00'23" West, a distance of 439.30 feet to a 5/8-inch iron rod with a cap stamped "KHA" set for corner;

South 89°59'37" East, a distance of 41.75 feet to an "X" cut set at the beginning of a non-tangent curve to the left having a central angle of 38°36'49", a radius of 42.00 feet, a chord bearing and distance of South 35°54'05" East, 27.77 feet;

In a southeasterly direction, with said curve to the left, an arc distance of 28.31 feet to an "X cut set for corner at the beginning of a reverse curve to the right having a central angle of 55°11'14", a radius of 42.00 feet, a chord bearing and distance of South 27°36'53" East, 38.91 feet;

In a southeasterly direction, with said curve to the right, an arc distance of 40.45 feet to an "X cut set for corner at the point of tangency of said curve;

South 00°01'16" East, a distance of 24.46 feet to the southeast corner of said Lot 1R2 and the southwest corner of said Lot 1R1, same being on the northerly right-of-way line of aforesaid Eldorado Parkway;

**THENCE** along the southerly line of said Lot 1R2, and the northerly right-of-way line of said Eldorado Parkway, the following:

North 87°00'01" West, a distance of 54.38 feet to a corner;

South 89°58'44" West, a distance of 137.50 feet to a 5/8-inch iron rod with a cap stamped "KHA" set for corner at the beginning of a tangent curve to the right having a central angle of 71°15'18", a radius of 66.00 feet, a chord bearing and distance of North 54°23'37" West, 76.89 feet;

In a westerly direction, with said curve to the right, an arc distance of 82.08 feet to the **POINT OF BEGINNING** and containing 2.420 acres (105,433 square feet) of land, more or less.

## Exhibit C

