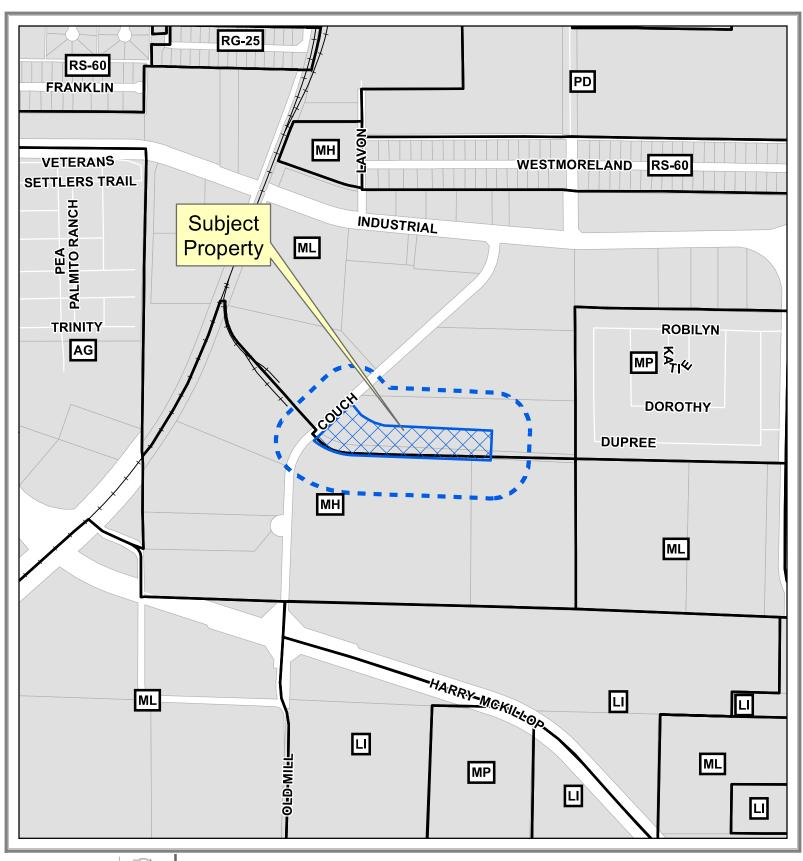
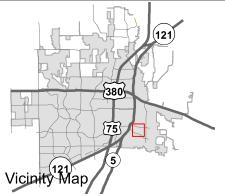
EXHIBIT A





Property Owner Notification Map

SUP2019-0005








EXHIBIT B

LEGAL DESCRIPTION

SITUATED in the City of McKinney, in the W.S. Richardson Survey, Abstract No. 747 of Collin County, Texas and being a part of Lot 1, Block C of McKinney Industrial Park No. 2, an addition to the City of McKinney, according to the plat thereof recorded in Cabinet C, Page 46, Plat Records, Collin County, Texas (P.R.C.C.T.) and as described in a deed to RL6015, LP, recorded in Document No. 20181004001242700, Deed Records, Collin County, Texas (D.R.C.C.T.) and said parcel being more particularly described by metes & bounds as follows:

BEGINNING at a 1/2 inch iron rod, topped with a red plastic cap, stamped "RPLS 4701", found on the southeast right-of-way line of Couch Drive (60' wide right-of-way) for the southwest corner of the above described Lot 1, Block C and same being the northwest corner of Lot 1R, Block D of McKinney Industrial Park No. 2, an addition to the City of McKinney, according to the Replat thereof, recorded in Cabinet 2008, Page 466, P.R.C.C.T.;

THENCE: North 46 deg. 37 min. 37 sec. East, along the common line of said Couch Drive and Lot 1, a distance of 310.56 feet to a point for corner and said point bears South 46 deg. 37 min. 37 sec. West - 153.37 feet from a 1/2 inch iron rod found for the northwest corner of said Lot 1, Block C and said point being in a non-tangent curve to the left, having a radius of 480.00 feet, a central angle of 36 deg. 01 min. 11 sec. and a chord that bears South 66 deg. 41 min. 41 sec. East – 346.22 feet;

THENCE: Departing from said Couch Drive, over & across said Lot 1, Block C and with said curve to the left, an arc distance of 354.20 feet to a point for corner;

THENCE: South 87 deg. 50 min. 04 sec. East, continuing across said Lot 1, Block C, a distance of 527.63 feet to a point for the northeast corner of this parcel;

THENCE: South 02 deg. 10 min. 00 sec. West, continuing across said Lot 1, Block C, a distance of 174.16 feet to a point for the southeast corner of this parcel on the south line of said Lot 1, Block C and same being the north line of Lot 2, Block D, an addition to the City of McKinney according to the Replat described above, recorded in Cabinet 2008, Page 466, P.R.C.C.T.;

THENCE: North 87 deg. 47 min. 53 sec. West, along the common line of said Lot 1, Block C and Lot 2, Block D, at 141.3 feet, pass a 1/2 inch iron rod, topped with a plastic cap, stamped "Bowden 4776", found for the northwest corner of said Lot 2, Block D and the northeast corner of the above described Lot 1R, Block D and continuing along the common line of said Lot 1, Block C and Lot 1R, Block D, a distance of 828.39 feet to a 1/2 inch iron rod found for corner at the beginning of a non-tangent curve to the right, having a radius of 407.04 feet, a central angle of 36 deg. 01 min. 11 sec. and a chord that bears North 70 deg. 03 min. 34 sec. West – 251.70 feet;

THENCE: Continuing along the common line of said Lot 1, Block C and Lot 1R, Block D and with said curve to the right, an arc distance of 255.89 feet to the POINT OF BEGINNING and containing 195,532 square feet or 4.489 acres of land.

EXHIBIT C

