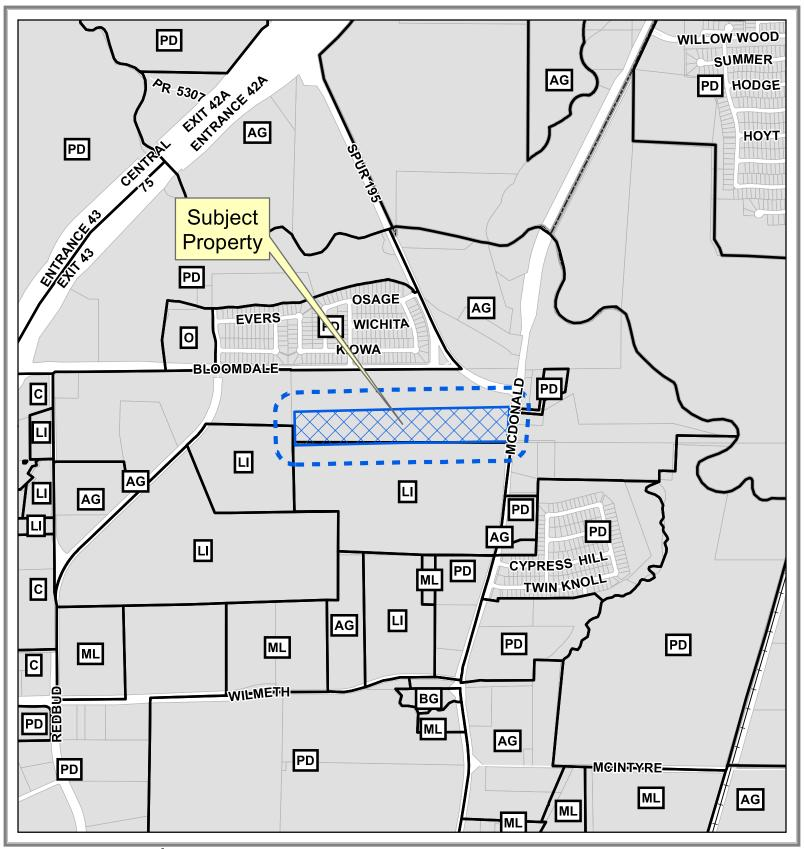
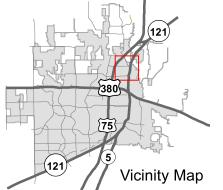
Exhibit A





Property Owner Notification Map

ZONE2019-0090







Exhibit B

GOODWIN & MARSHALL &

CIVIL ENGINEERS ~ PLANNERS ~ SURVEYORS

EXHIBIT "A" LEGAL DESCRIPTION PROPOSED ZONING "LI"

All that certain lot, tract, or parcel of land, situated in a portion of the John Hart Survey, Abstract No. 423, City of McKinney, Collin County, Texas, being part of that certain called 47.608 acre tract described in a deed to Seminole BloominFive, LP recorded in Instrument No. 20080317000317660 of the Deed Records of Collin County, Texas (DRCCT), and being more completely described as follows, to-wit:

BEGINNING at a 3/4" iron rod found for the Southeast corner of said 47.608 acre tract, the Northeast corner of a called 65.326 acre tract described in a deed to Core5 Industrial Partners, LLC recorded in Instrument No. 20190313000261830 (DRCCT), and being in the West right-of-way line of State Highway No. 5 (100' right-of-way width);

THENCE South 89 deg. 17 min. 10 sec. West departing said West right-of-way and continue along the South line of said 47.608 acre tract and the North line of said 65.326 acre tract, a distance of 377.97 feet to a 1/2" iron rod found;

THENCE South 88 deg. 45 min. 26 sec. West along said North and South lines, a distance of 328.74 feet to a 1/2" iron rod found;

THENCE South 89 deg. 28 min. 26 sec. West along said North and South lines, a distance of 471.89 feet to a 1/2" iron rod found;

THENCE South 88 deg. 42 min. 55 sec. West along said North and South lines, a distance of 1,310.19 feet to a 1" iron rod found for the Southwest corner of said 47.608 acre tract, the Northwest corner of said 65.326 acre tract, and being in the East line of Lot 1, Block A of Collin County Public Safety Addition recorded in Instrument No. 20180607010002640 of the Plat Records of Collin County, Texas (PRCCT);

THENCE North 0 deg. 50 min. 36 sec. West along the West line of said 47.608 acre tract and the East line of said Lot 1, Block A, a distance of 241.61 feet to a 1/2" iron rod found;

THENCE North 01 deg. 01 min. 14 sec. West along said East and West lines, at 3.68 feet pass a 1/2" iron rod found for the Northeast corner of said Lot 1, Block A, continue a total distance of 73.77 feet to a 1/2" iron rod found;

Exhibit B

GOODWIN & MARSHALL &

CIVIL ENGINEERS ~ PLANNERS ~ SURVEYORS

THENCE North 01 deg. 7 min. 0 sec. West along the West line of said 47.608 acre tract, a distance of 138.33 feet to a 1/2" capped iron rod set stamped "GOODWIN & MARSHALL", hereinafter referred to as 1/2" capped iron rod set;

THENCE South 89 deg. 48 min. 33 sec. East departing said West line, a distance of 2,540.32 feet to a 1/2" capped iron rod set in the East line of said 47.608 acre tract and being in the West right-of-way line of said State Highway No. 5, from which a 1/2" iron rod found for the most easterly Northeast corner of said 47.608 acre tract bears North 8 deg. 4 min. 2 sec. East - 144.28 feet;

THENCE South 8 deg. 4 min. 2 sec. West along said East line and West right-of-way line, a distance of 126.95 feet to a 1/2" capped iron rod set for a Point of Curvature of a circular curve to the left, having a radius of 2914.90 feet, a central angle of 4 deg. 0 min. 0 sec., and being subtended by a chord which bears South 6 deg. 4 min. 2 sec. West - 203.46 feet;

THENCE in a southerly direction along said curve to the left, the East line of said 47.608 acre tract, and the West right-of-way line of said State Highway No. 5, a distance of 203.50 feet to a 1/2" capped iron rod set, from which a 1/2" iron rod found bears North 32 deg. 20 min. 11 sec. East - 2.14 feet;

THENCE South 4 deg. 4 min. 2 sec. West along said East line and West right-of-way line, a distance of 71.80 feet to the **POINT OF BEGINNING**, containing 1,064,955 square feet or 24.448 acres of land, more or less.

Bearings are referenced to Texas State Plane Coordinate System, North Central Zone (4202), North American Datum of 1983 as derived from GPS observation.

Exhibit map attached and made a part hereof.




Exhibit C

