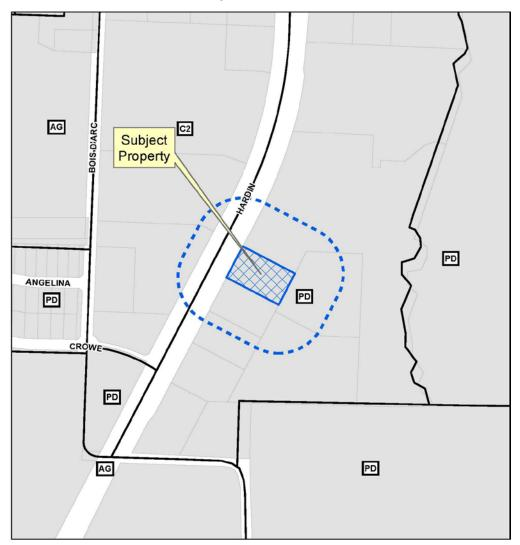
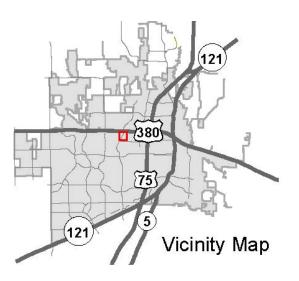
7-11 SUP

19-0007SUP

Location Map

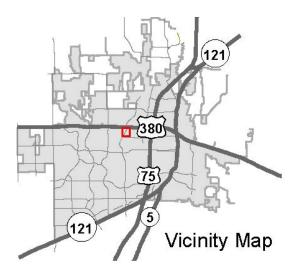






Aerial Exhibit



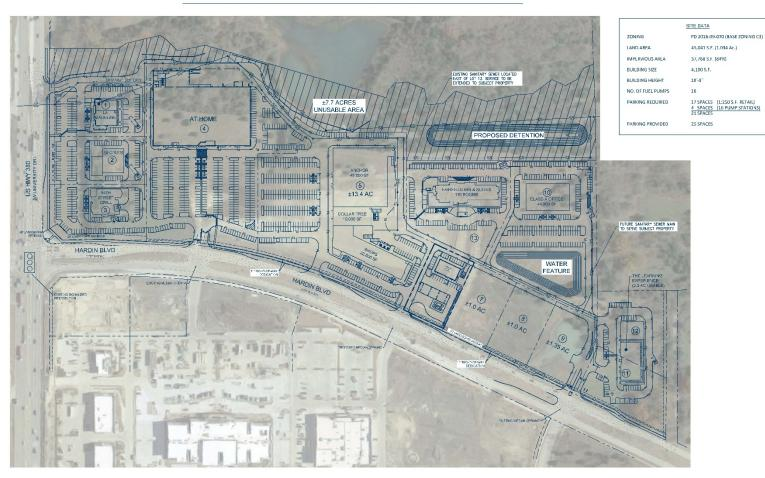




Looking East



FOR INFORMATION PURPOSES ONLY



Surrounding development

Proposed SUP Exhibit

