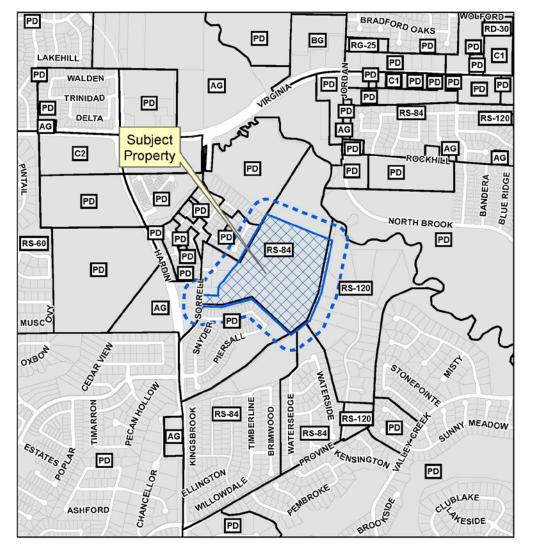
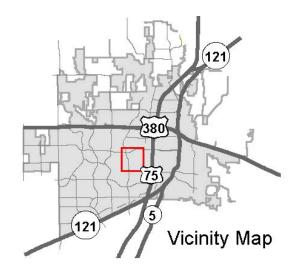
Hardin Lakes Estates Rezoning

19-0077Z

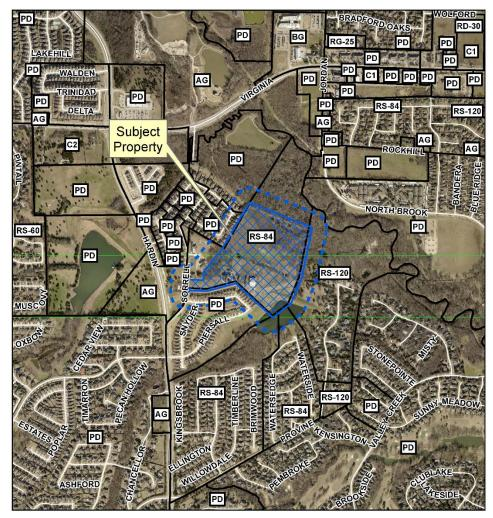
Location Map

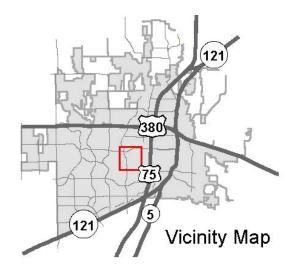












Surrounding Area



Looking East from Sorrell Road

Proposed Zoning Exhibit

METES & BOUNDS DESCRIPTION DATED: NOVEMBER 19, 2019

STRATE IN THE STATE OF TEXES, COUNTY OF COLLIN JAKE CITY OF VERHIER, CENE THAT OF THE ALD "INSTRADE CONTROL OF VERHIER AND THAT OF THE ALD "INSTRADE STATUS AND THE ADVECTOR OF THE ALD THAT OF THAT ZOTATIZZOUSTOTION OF THE ALD THAT OF THAT OF THAT ZOTATIZZOUSTOTION OF THE ALD THAT OF THAT OF THAT ZOTATIZZOUSTOTION OF THE ALD THAT OF THAT OF THAT ZOTATIZZOUSTOTION OF THE ALD THAT OF THAT OF THAT ALL ADVECTORS OF OLD IN COMPANY THAT AND THAT OF THAT THAT ALL ADVECTORS AND THAT OF THAT ALL ADVECTORS AND THAT ALL ADVECTORS OF THAT ALL ADVECTORS, SAID PREVAILS THAT ALL ADVECTORS AND THAT OF THAT ALL ADVECTORS AND THAT ALL ADVECTORS OF THAT ALL ADVECTORS, SAID PREVAILS THAT ALL ADVECTORS AND THAT ALL ADVECTORS, SAID PREVAILS THAT ALL ADVECTORS AND THAT ALL ADVECTORS, SAID PREVAILS

2015, MOZ 427 OF SAD PAY INCORES, SAD PRYMINS NEND MORE PARTCULARY DISCRIPTORS FOLLOWS, MEMONING AL COPPED NON NOD ST. FOR 1-4. SD.1H LINE OF SAD PRIMES, SAD CONNER BEING ME SOUTHERST CONNER OF SAD LOT / AND BEING ON THE EAST NON-1-CH-MAY THE OF SOUNCEL ROLD;

L' THENCE WITH THE SOUTH LINE OF SHO PREMISES, NORTH 67-4610" WEST, 33-7" FEET TO AN ANGLE POINT IN CENTER OF SHO ROAD, SHO FOONT BEING THE SOUTHWEST CORNER OF SHO FREMESS;

L2 THENCE WITH THE CENTER OF SAID ROAD AND WITH A WEST LIVE OF SAID PREVENSES, WORTH D2141001 FEAST, $2^{+}.2^{+}$

LS THENCE WITH A NORTH LINE OF SAID FREMISES, SOUTH 8746'00" EAST, 25.51 FEET TO A CAPPED IRDN ROD SET FOR A NORTHWEST CORNER OF SAID LDT 6;

L4 THINGE WITH A NORTH LINE OF SAID ERRVISTS AND SAID LD LE, SOUTH BEISD'SST LAST, 250,34 FLET ID A 1/2 TRON ROD FOUND AT AN INTLIGAL CORNER OF SAID PREMISES.

1 COLC 401 In C YECT LIKE O' SHO PROJECT AS CALLONG UNDER THE PROF. II 189 PETT TO A CAMEDIA ONLY IN BORT 10 YOUND TO THE PETT TO A CAMEDIA ONLY IN BORT 2004/18 PECT, TOUR YET TO A CAMEDIA ONLY IN BORT 2004/18 PECT, TOUR YET TO A CAMEDIA ONLY IN BORT 2004/18 PECT, TOUR YET TO A CAMEDIA ONLY IN BORT 2004/18 PECT 1001, TOUR YET TO A CAMEDIA ONLY IN BORT 2004/18 PECT 1001, TOUR YET TO A CAMEDIA ONLY IN DECIDENCE ONLY IN THE A CAMEDIA ONLY IN BORT 2004/18 PECT 1001, TOUR YET TO A CAMEDIA ONLY IN DECIDENCE ONLY IN THE TO A CAMEDIA ONLY IN BORT 2004/18 PECT 1001, TOUR YET TO A CAMEDIA

The transmission of the theory of the transmission of the transmi

1'S THENCE WITH THE NORTH LINE OF SAID FREMISES, SOUTH BEY13'59" RASI, 1,246.31 FEET TO AN ANGLE POINT FOR THE NORTHEAST CORNER OF SAID PREMISES:

L21 THENCE WITH THE SOUTH LINE OF SND PREMISES, SOUTH 251526* WISH, 461,49 TEEL TO A CAPPED REV. R00 TEUMD AT AN ANGLE PORT OF SHD PREMISES, L22 THENCE WITH THE SOUTH LINE OF SAUD PREMISES, NORTH RE252.21* WISH, 26634 FEET TO A CAPPED REV. R00 FRUM RE252*21* WISH, 26634 FEET TO A CAPPED REV. R00 FRUM RE252*21* WISH, 26634 FEET TO A CAPPED REV.

ROD FOUND AT AN AVAILE FORM OF SHID PREVISES: L23 THENCE WITH THE BOUTH LINE OF SHID PREVISES. SOLTH 44724111 WIST, BLIGE FFET TO THE POINT OF BEDRIVING AND CONTAINING 41.80 ACRES OF LINE, KOR OF LESS.

