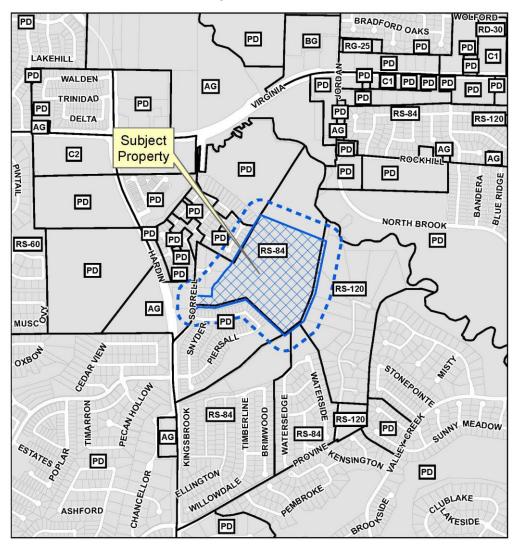
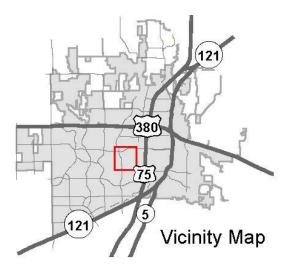
Hardin Lake Estates Rezoning

19-0077Z

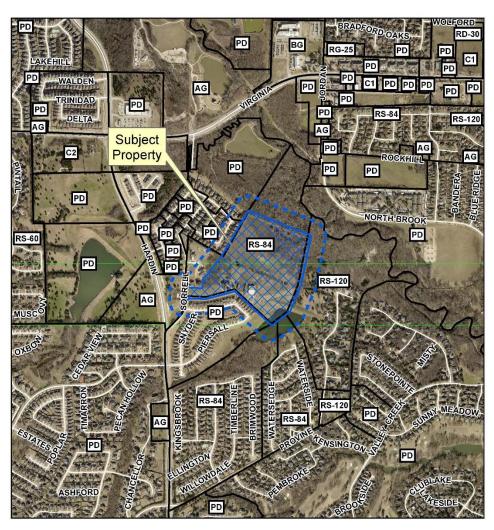
Location Map

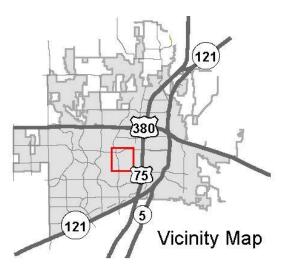






Aerial Exhibit





Surrounding Area



Looking East from Sorrell Road

Proposed Zoning Exhibit

MITES & BOUNDS DESCRIPTO

SEMATION IN THE SIME OF TOMAS, COUNTY OF COULDIN WAS THE OF MASSING, CRICK PRIOR OF THE WID THOMPSON THE STATE OF THE WID THOMPSON OF THE WID THOMPSON 28 TOM WRITE THAT, AS RECORDED IN DOC. WID THOMPSON OF COULD COUNTY OF THE WID THOMPSON OF THOMPSON OF COULD COUNTY AS OF THE WID THOMPSON OF THOMPSON OF COULD COUNTY AS OF THE WID THOMPSON OF THOMPSON OF THE PERCORD OF COUNTY THOMPSON OF THOMPSON OF THE WID THE

HEGRAINS AT A CAPPED MON MOD SE FOR THE SOLIN LINE OF SAD HORNESS, SAD CORNER BLINC HE SOUTHERS CORNER OF SAD COT AND SENS ON THE EAST RICHT-OF-MAY LINE OF SORRIEL ROAD;

L' THENCE WITH THE SOUTH LINE OF SAID PREMISES, HORTH 67-610° WEST, 33.7° PETT TO AN ANGLE POINT CENTER OF SAID ROAD, SAID FONT BEING THE SOUTHWES CORNER OF SAID PREMISES;

L2 THENCE WITH THE CENTER OF SAID ROVO AND WITH A WEST I AS OF SAID PRIVACES, NOTH- DOTA'S OF SAID TO AN ANGE FORM IN THE CENTER OF SAID RIGHD FOR THE MORTH-WEST CORN'TE SAID PRIVACES, SOUTH- SAID THENCE WITH A MORTH LINE OF SAID PRIVACES, SOUTH SAID THENCE WITH A MORTH LINE OF SAID PRIVACES, SOUTH SAID THE TO A CUPPED INCOVERS OF SAID THE TOWN ROSS OF THE TOWN ROSS

L4 THENCE WITH A NORTH LINE OF SAID FRENISTS AND SAID LD G, SOUTH BETS/T-S/T LAST, 250,34 FLET ID A 1/2" BROW ROD TOURD AT AN INTERNAL CORNER OF SAID PREMISES.

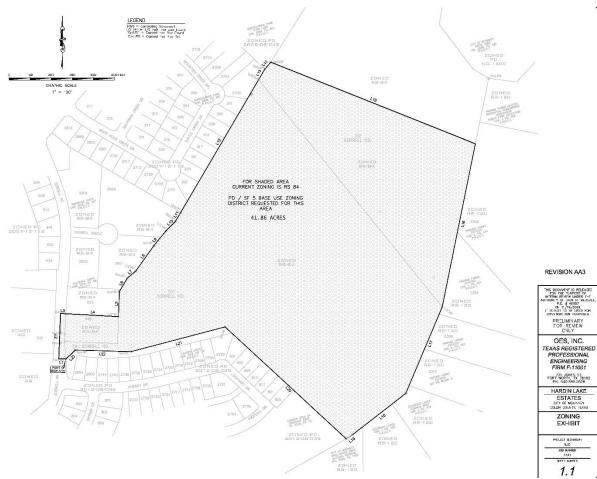
TOCK OFF THE WEST LIKE OF MACH PROMISES AS PROMISES OF THE WEST LIKE OF THE AS A CHAPTER OF THE PROMISES OF THE WEST LIKE OF THE AS A CHAPTER OF THE ASSAULT AS A CHAPTER

1.2 THERCE WITH THE WIST LINE OF SAID PRINCIPES, NORTH SOTES MAN, 750.18 SHELL TO A 5/8" INON NORTH SOTES MAN ANGLE POINT OF SAID PRINCIPES, 2.3 THERCE, WITH THE WEST LINE OF SAID PRINCIPES, 1.2 THERCE, WITH THE WEST LINE OF SAID PRINCIPES.

L'4 THENCE WEN THE WEST LINE OF SAID PREMISES, NORTH 407-7'28" EAST, 42:96 FEET TO A CAPTED IRON ROD FOUND FOR THE NORTH-WEST CORNES OF SAID DEPUMPER.

SIGN RETORAT CAST, LOCALLY THEST THAN A WARE FORM THE WORLD CASES OF SECOND PROMISES AS THE TOTAL CASE OF SECOND PROMISES AS THE TOTAL CASE OF SECOND PROMISES AS THE TOTAL CASE OF THE TOTAL CA

LET THEREOF WITH THE SOUTH LINE OF SAME PREMISES, SOUTH TO SEED WITH MICH. OF LET ID A. CHAPTED BOY MICH. OF LINE AND THE SAME PREMISES. THE SAME PROPERTY OF SAME PREMISES, OF THE SAME PROPERTY OF SAME PREMISES, OF THE SAME PROPERTY OF SAME PREMISES, OF THE SAME PROPERTY OF SAME PREMISES, SOUTH ACCOUNTY OF THE OF SAME PREMISES, SOUTH ACCOUNTY OF THE SAME PROPERTY OF THE POST OF THE POST OF THE SAME PROPERTY OF THE SAME PROPER



INFORMATION ONLY

Conceptual Layout (Informational Only)



