

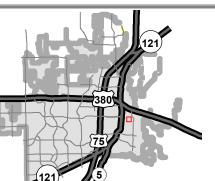
1209 GOUGH ST

- - - 200' Buffer

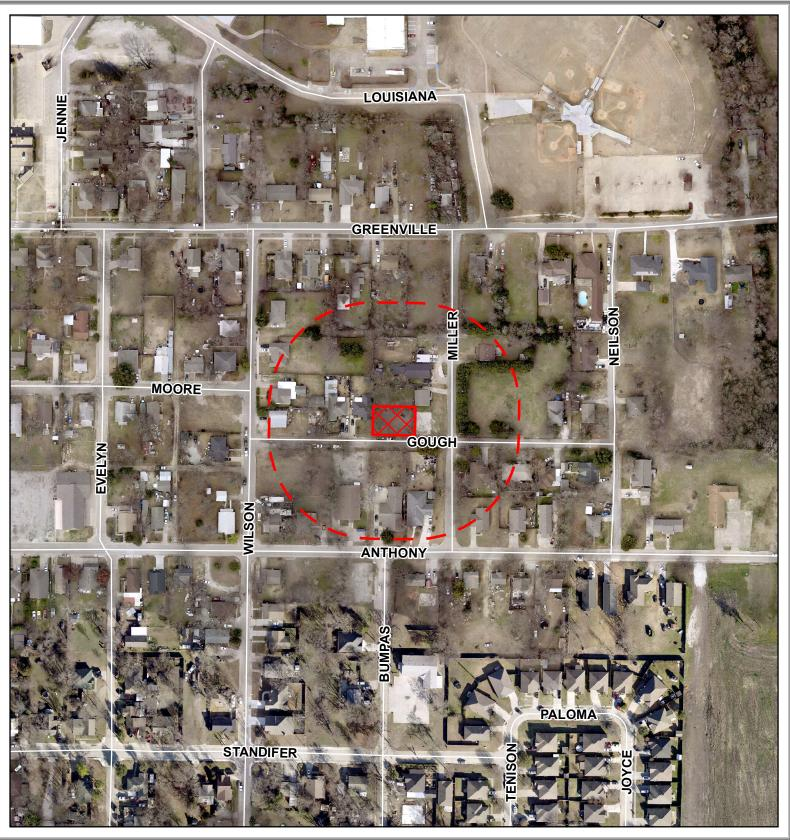
Source: City of McKinney GIS Date: 10/21/2020 DISCLAIMER: This map and information contained in it were developed exclusively for use by the City of McKinney. Any use or reliance on this map by anyone else is at that party's risk and without liability to the City of McKinney, its officials or employees for any discrepancies, errors, or variances which may exist.

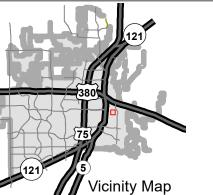


цġ



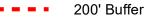
Vicinity Map



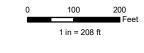


Board of Adjustments Map

1209 GOUGH ST



Source: City of McKinney GIS Date: 10/21/2020



Ν

DISCLAIMER: This map and information contained in it were developed exclusively for use by the CHy of McKinney. Any use or reliance on this map by anyone else is at that party's risk and without liability to the City of McKinney, its officials or employees for any discrepancies, errors, or variances which may exist.

MCKINNEY T E X A S Unique by nature.