McKinney East Rezone

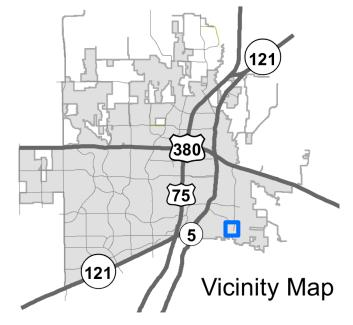
25-0005Z

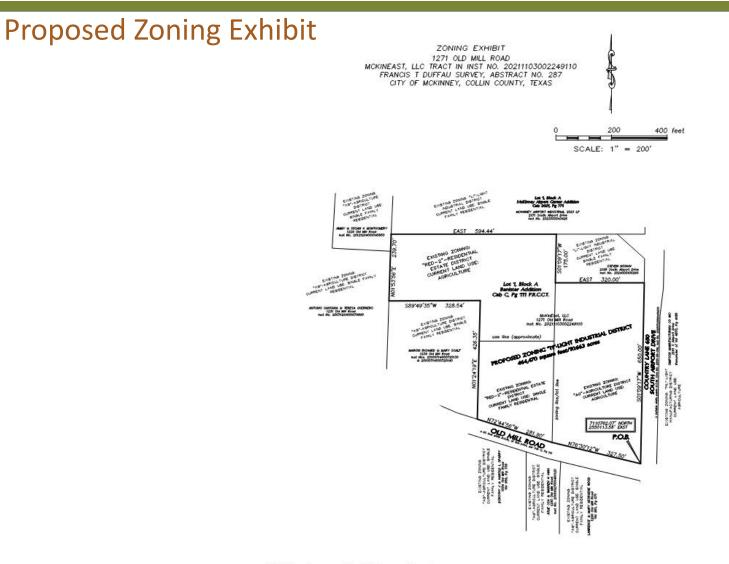
Location Map



Aerial Exhibit








Subject Boundary prepared in 2021 for survey. Property configurations across all streets are per record information.

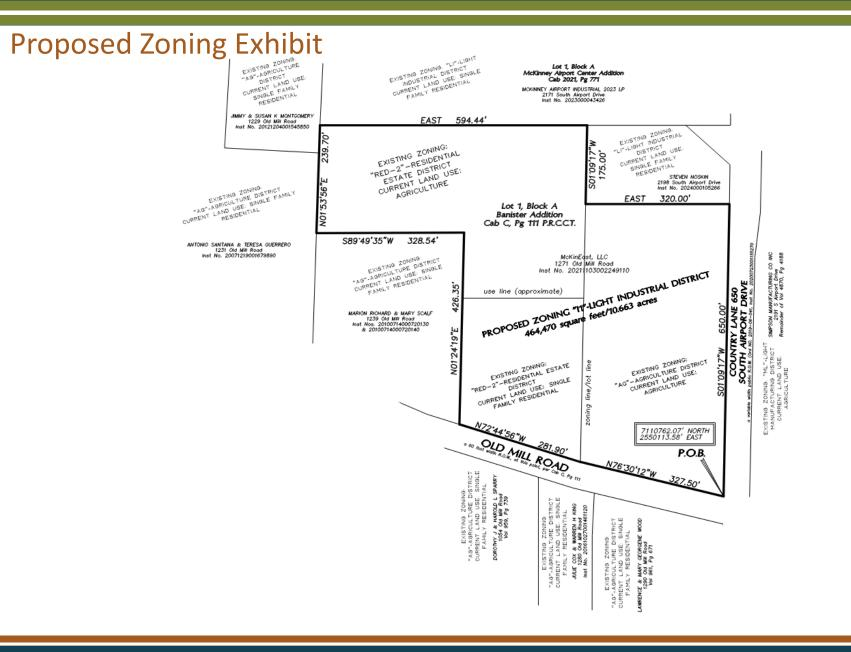
Coordinate information per Earthpoint & Google Earth

February 3, 2025 Project No. 21044

sheet 2 of 2



1100 E. Campbell Road, Suite 240 Richardson, Texos 75081 PIBURN& ph: (214) 328-3500 fox: (214) 328-3512 COMPANY email@piburncompany.com



Master Thoroughfare Plan Overlay

