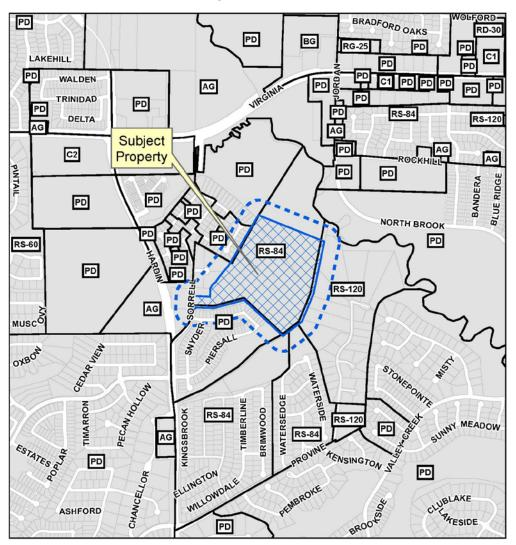
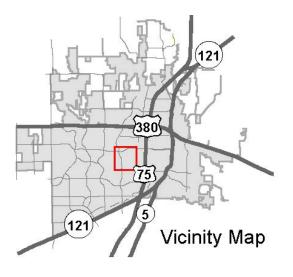
Hardin Lakes Estates Rezoning

19-0077Z

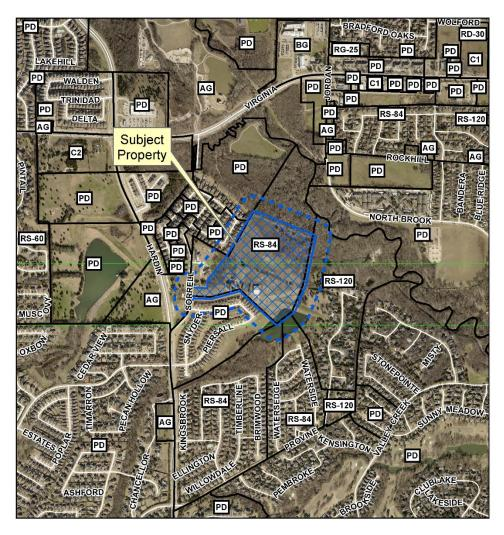
Location Map

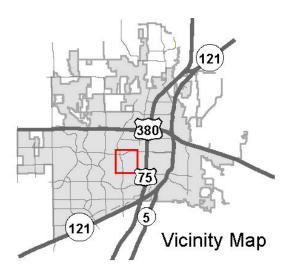






Aerial Exhibit





Surrounding Area



Looking East from Sorrell Road

Proposed Zoning Exhibit

METES & BOUNDS DESCRIPTION

STRAIGO IN THE SINC OF TOMA, COUNTY OF COULT MAD FOR OF ACCESSING PROCESSING THE WAS THOMPSON OF THE WAS THAT HE RECORDED IN DOC. MOLICILIDATE SECTION ACCESSING OF THE RECORDED IN DOC. MOLICILIDATE COULT COUNTY ALL OF UP A. BOCK A OF MADDALE PROCESSING OF THE WAS THOMPSON ACCESSING TO COULT COUNTY ALL OF UP A. BOCK A OF MADDALE PROCESSING OF CO. IN COUNTY THANK, AND CO. TO PROCESSING OF CO. IN COUNTY THANK, AND CO. TO HAVE PROCESSING OF CO. IN COUNTY THANK, AND CO. TO HAVE PROCESSING OF CO. IN COUNTY THANK, AND CO. TO HAVE PROCESSING OF CO. IN COUNTY THANK, AND CO. TO HAVE PROCESSING OF CO. IN COUNTY THANK, AND CO. TO HAVE PROCESSING OF THE PROCESSING OF CO. TO HAVE PROCESSING OF THE PROCES

BEGINNO AT A DAPPED MON MOD SE FOR THE SOLTH LINE OF SKID MENISES, SKID CORNER BEING HE SOUTHWEST CORNER OF SAID COT 7 AND SENS ON THE EAST RICHT-OF-MAY LINE OF SORRIEL ROAD;

L' THENCE WITH THE SOUTH DINE OF SWID PREMISES, NORTH 67-4610" WEST, 33.71 FEET "C AN ANGLE POIN CENTER OF SWID ROAD, SWID FORTH BEING THE SOUTHWI CORNER OF SWID PREMISES;

L2 THENCE WITH THE CENTER OF SAID ROAD AND WITH A WEST I LIFE OF SAID REVISES, VOTH- DO'L4 YOU FAST, 25/13,7 FORT ON A MOUTE POINT IN THE CENTER OF SAID ROAD FOR THE MORTH-WEST CORN'TE SAID PRIVILESS, SOUTH AT 46'00' BAST, 25.51 FEET TO A CHEPTO RIGHT NOW NOT SET

L4 THENCE WITH A NORTH LINE OF SAID PREMISES AND SAID LD E, SOUTH BESSTOOT LAST, VSCLON FLET TO A 1/2" ROW ROD FOUND AT AN INTERNAL DORWLE OF SAID PREMISES.

THE COLD THE TO THE O' MAD PROMISES AS COLOURS OF YOUR TO THE AS COMMENT OF THE TOTAL A COMMENT OF THE TOTAL A COMMENT OF THE ASSOCIATION OF THE TOTAL A COMMENT OF THE ASSOCIATION OF THE TOTAL A COMMENT OF THE ASSOCIATION OF THE ASSOCIATION

L'2 THENDE WITH THE WEST LINE OF SAID PREMISES, NORTH 30735765 MART, 720.18 PAIR TO A 3/8" NOR NOD COUND AL AS ARCLE POINT OF SAID PREMISES; L'3 THENDE WITH THE WEST LINE OF SAID PREMISES;

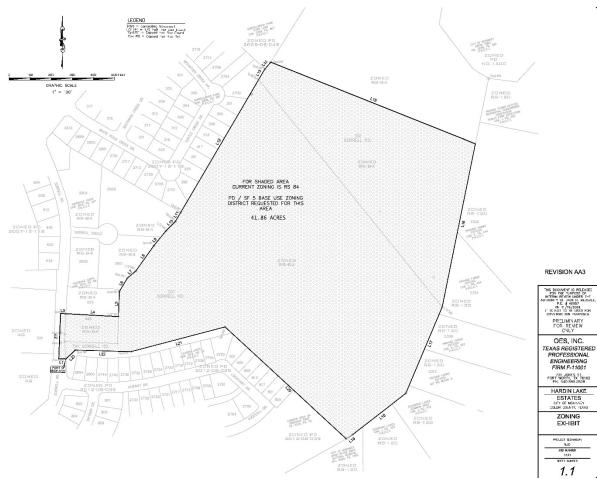
L'4 THENCE WEN THE WEST LINE OF SAID PRENISES, NORTH 40"-7"28" EAST, 42:96 FEET TO A CAPTED IRON ROD FOUND FOR THE NORTH-WEST CORNES OF SAID DEPUMPER.

SOUTH REPUSED SHAT, TAKAS, FREE TO ALL MADE, POINT FOR THE WORTH-STORMED OF SHATE PROBLEMS.

THE WORTH-STORMED OF SHATE PROBLEMS.

THE WORTH SHATE THE OF SHAD PROBLEMS OF SHATE PROBLEMS OF SHATE PROBLEMS OF SHATE PART THE OF SHADE SHATE TO ALL TO ALL THE WORTH SHATE PROBLEMS OF SHATE PART THE WORTH SHATE PROBLEMS OF SHATE PROBLEMS OF

221 THERCE WITH THE SOUTH LINE OF SHIP PREVIOUS BY SHIP THE SOUTH FOR THE TO A CHAPTER SHIP THE OF SHIP PREVIOUS WORTH RESIDENT WEST, 265 SHIP TETT TO A CHAPTER BY SHIP THE SOUTH LINE OF SHIP PREVIOUS BY SHIP THE SHIP T



Conceptual Layout (Informational Only)

