

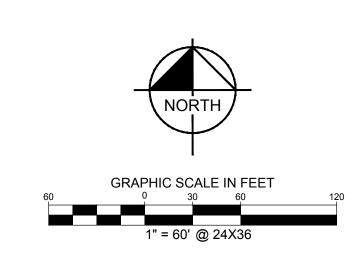
**BEGINNING** at a railroad spike found for the northwest corner of the said called 6.471 acre tract; said railroad spike being in the center of McIntyre

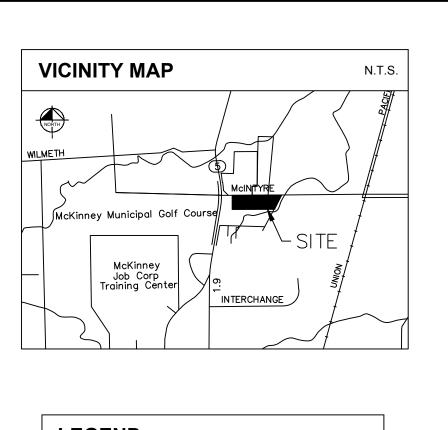
THENCE South 88°41'18" East, along said McIntyre Road, a distance of 1031.16 feet to a point for the northeast corner of the said called 6.471 acre

THENCE South 28°10'38" West, departing said McIntyre Road and along the east line of the said called 6.471 acre tract, a distance of 331.03 feet a

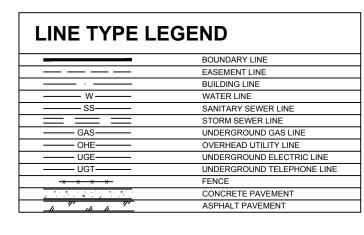
THENCE North 88°35'49" West, along the south line of the said called 6.471 acre tract, a distance of 881.57 feet to a 1/2" iron rod found for the

THENCE North 01°18'42" East, along the west line of the said called 6.471 acre tract, a distance of 293.90 feet to the POINT OF BEGINNING and









## **ZONING EXHIBIT** 6.5 ACRE TRACT WILLIAM DAVIS SURVEY, ABSTRACT NO. 248 CITY OF MCKINNEY,

