PRELIMINARY-FINAL PLAT FOR

TRINITY FALLS PLANNING UNIT 8 WEST

CITY OF MCKINNEY ETJ, COLLIN COUNTY, TEXAS



ENGINEER



6160 WARREN PARKWAY STATE OF TEXAS
SUITE 210 REGISTRATION NO. F-928
FRISCO, TEXAS 75034
PH. (972) 335-3580
CONTACT: JACKSON D. WOODRUFF, P.E.

MUNICIPAL UTILITY DISTRICT

MCKINNEY MUNICIPAL UTILITY DISTRICT NO. 2 OF COLLIN COUNTY 1980 POST OAK BLVD., SUITE 1380 HOUSTON, TX 77056 TEL: (713) 960-9977 CONTACT: RUSSELL THOMSEN

OWNER/DEVELOPER

TRINITY FALLS HOLDING, LP 5900 S LAKE FOREST DRIVE SUITE 350 MCKINNEY, TX 75070 CONTACT: ROBERT DITTHARDT (713) 960-9977



PROJECT LOCATION

VICINITY MAP

1" = 2,000'

MAY 2022

PRELIMINARY-FINAL PLAT FOR REVIEW PURPOSES ONLY

SHEET INDEX

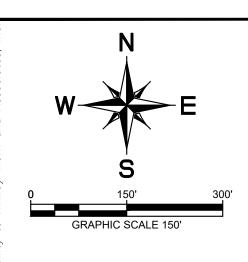
NOTE: ALL PROPOSED LOTS SITUATED ENTIRELY

THE CITY'S EXTRATERRITORIAL JURISDICTION

COMPLY WITH THE SUBDIVISION ORDINANCE

OUTSIDE THE CITY'S CORPORATE LIMITS AND WITHIN

Sheet Number	Sheet Title
C-1	PRELIMINARY COVER SHEET
C-2	PRELIMINARY - FINAL PLAT SHEET INDEX
P-1	PRELIMINARY PLAT
P-2	PRELIMINARY PLAT
N-1	NEIGHBORHOOD EXHIBIT
	C-1 C-2 P-1 P-2



CALLED 72 ACRES MASTER DEVELOPER HERITAGE FARMS, INC INST. NO. 20210113000083990 O.P.R.C.C.T.

SHEET P-1

EXISTING TRINITY FALLS PLANNING UNIT 8

PHASE 2

HONEY CREEK (FOR REFERENCE ONLY)

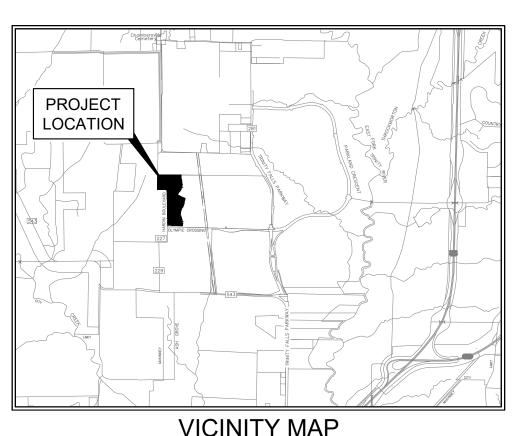
EXISTING TRINITY FALLS PLANNING UNIT 8 PHASE 1

EXISTING OLYMPIC CROSSING

CALLED 26 ACRES LENNAR HOMES OF TEXAS LAND & CONSTRUCTION, LTD. INST. NO. 20210415000762870 O.P.R.C.C.T.

SHEET P-2

CALLED 27 ACRES LENNER HOMES OF TEXAS LAND & CONSTRUCTION, LTD. INST. NO. 20210415000762910 O.P.R.C.C.T.



VICINITY MAP

NOTE:

PRELIMINARY — FINAL PLAT FOR REVIEW PURPOSES ONLY.

2. ALL PROPOSED LOTS SITUATED ENTIRELY OUTSIDE THE CITY'S CORPORATE LIMITS AND WITHIN THE CITY'S EXTRATERRITORIAL JURISDICTION COMPLY WITH THE SUBDIVISION ORDINANCE.

CITY PROJECT NUMBER: XXXXXXXXX

PRELIMINARY - FINAL PLAT SHEET INDEX

TRINITY FALLS PU8 WEST

226 RESIDENTIAL LOTS / 16 OPEN SPACES BEING 42.22 ACRES OUT OF THE J. EMBERSON SURVEY, ABSTRACT NO. 294

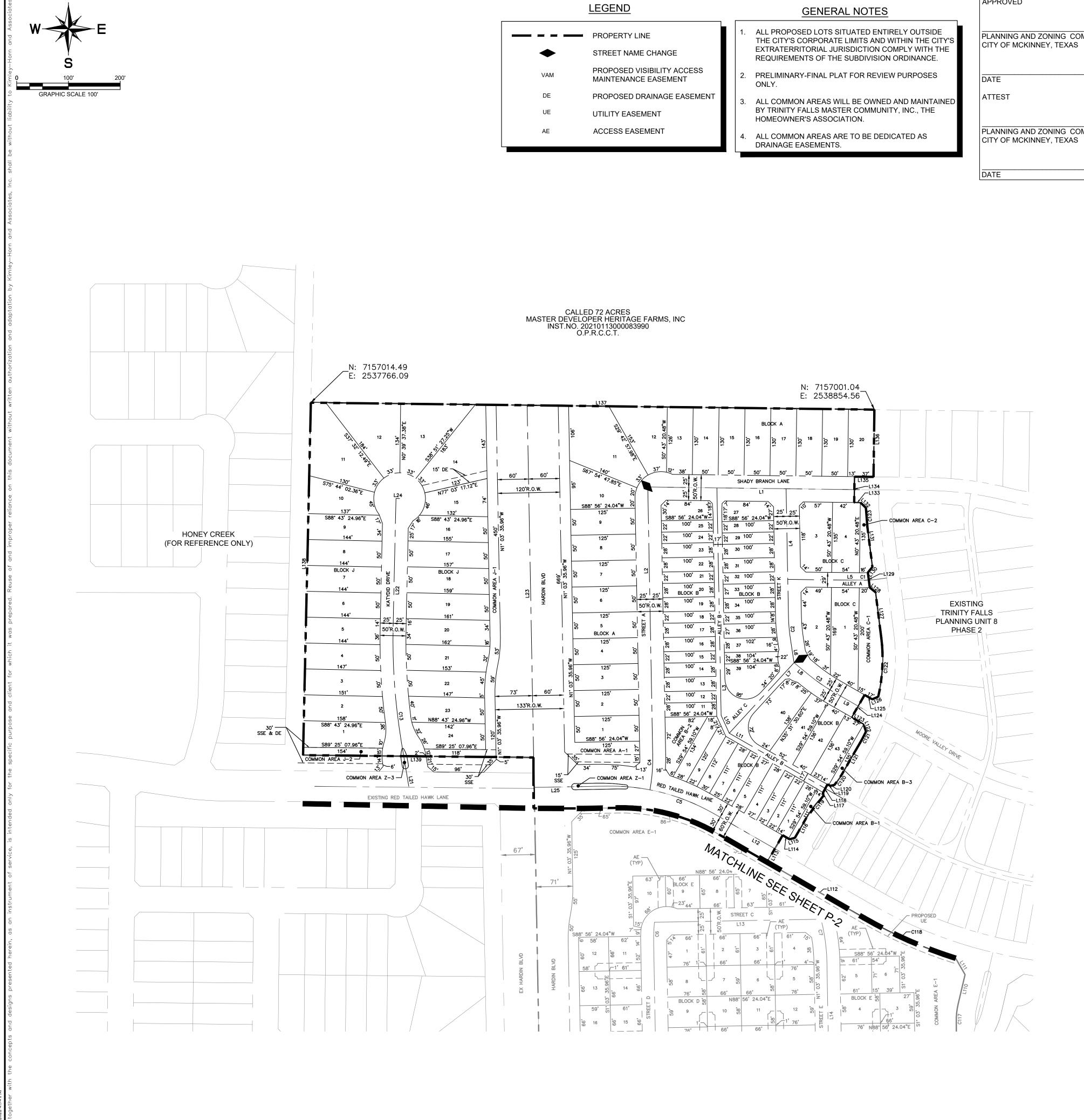
CITY OF MCKINNEY, COLLIN COUNTY, TEXAS

Trinity Falls Holding, LP 5900 S Lake Forest Drive Suite 350 McKinney, TX 75070 Tel: (713) 960-9977 Contact: Robert Dittihardt

DEVELOPER: Trinity Falls Holding, LP 5900 S Lake Forest Drive, Suite 350 McKinney, TX 75070 Tel: (713) 960-9977 Contact: Robert Dittihardt

6160 Warren Parkway, Suite 210 Frisco, TX 75034 Tel: (972) 335-3580 Contact: JACKSON D. WOODRUFF,

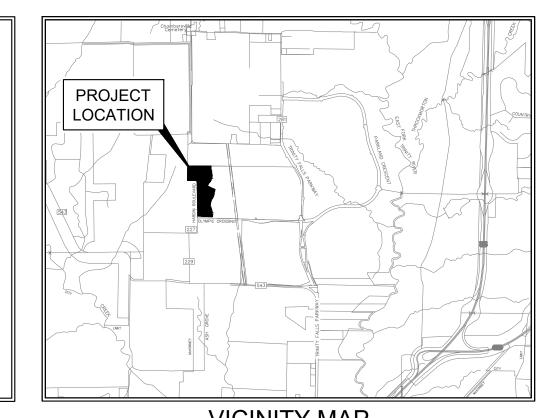
DESIGNEDDRAWNCHECKEDSCALEDATEKH PROJECT NO.LBCGSTJDWAS SHOWNMAY 2022068150295



APPROVED

PLANNING AND ZONING COMMISSION CHAIRMAN

PLANNING AND ZONING COMMISSION CHAIRMAN



KEY MAP

VICINITY MAP

STREET ALINGMENT LINE TABLE				STF	REET A	LINGMENT C	URVE	TABLE	
LINE	LENGTH	BEARING	CURVE	RADIUS	LENGTH	CHORD BEARING	CHORD	DELTA	TANGENT
L1	409.01	S89°16'39.52"E	C1	250.00'	34.32'	N86*47'23"E	34.29'	7*51'54"	17.19'
L2	517.28	N1°03'35.96"W	C2	350.00'	46.83	S4*53'35"E	46.80'	7*39'58"	23.45'
L3	439.38	N1°03'35.96"W	С3	350.00'	57.52'	S55*22'31"E	57.46'	9*25'00"	28.83'
L4	244.71	N1°03'35.96"W	C4	350.00'	68.05	N4°30'37"E	67.95	11'08'27"	34.14'
L5	138.28	S89°16'39.52"E	C5	400.00'	216.26	N75°34'18"W	213.63'	30 ° 58'35"	110.84
L6	45.30	S8°43'34.15"E	C13	1200.00'	224.38'	S4*04'49"E	224.05	10°42'48"	112.52'
L7	184.90	S42°35'51.31"W							
L8	37.73	N50°40'00.91"W							
L9	64.68	N60°05'00.90"W							
L10	37.95	N24°23'09.45"W							
L11	253.26	N60°05'00.90"W							
L12	146.06	N60°05'00.90"W							
L21	88.67	S9*26'12.55"E							
L22	246.79	S1°16'35.04"W							
L23	680.46	N1°03'35.96"W							
L24	7.00	N88°43'24.96"W							
L25	139.98	S88*56'24.04"W							

PROPERTY BOUNDARY LINE TABLE				PERT	/ BOUN	NDARY LINE	TABLE		
LINE	LENGTH	BEARING	LINE	LE	NGTH	BEARIN	G		
L113	60.00	N29°54'59.10"E	L130	1.	3.81	N39°11'08.	92 " E		
L114	15.50	S60°05'00.90"E	L131	78	3.00	N7 ° 08'33.9	9"W		
L115	10.61	N74°54'59.10"E	L132	14	1.32	N44 * 59'38.	90"W		
L116	44.69	N29°54'59.10"E	L133	12	2.63	N89 * 16'39.	52"W		
L117	6.15	N5°56'28.89"W	L134	50	0.00	N0°43'20.4	18"E		
L118	18.03	N27*59'02.11"E	L135	36	6.74	S89 ° 16'39.	52"E		
L119	6.03	S62°00'57.89"E	L136	13	0.00	N0°43'20.4	18"E		
L120	7.87	N79°51'10.12"E	L137	108	38.66	N89 ° 16'39.	52"W		
L121	70.26	N29°54'59.10"E	L138	68	1.26	S1°16'35.0	4"W		
L122	14.83	N17°41'55.56"W	L139	44	5.72	S89 ° 25'07.	96"E		
L123	26.65	N60°05'00.90"W		PROF	PERTY	BOUNDARY	CURVE	TABLE	
L124	50.00	N29°54'59.10"E	CURVE	RADIUS	LENGTH	CHORD BEARING	CHORD	DELTA	TANGENT
L125	17.06	S60°05'00.90"E	C119	200.00'	53.93'	N37*38'28"E	53.77	15 ° 26'59"	27.13'
L126	12.51	N66°49'57.76"E	C120	138.50	26.03	N35°18'03"E	25.99	10°46'07"	13.05'
L127	88.69	N7°08'33.99"W	C121	325.00	24.15	N27°47'17"E	24.14	415'25"	12.08'
L128	14.43	N50°57'22.41"W	C122	325.00	114.72	N2*58'10"E	114.12	2013'28"	57.96'
L129	29.06	N7*08'17.01"W	C123	375.00	37.01	N4°18'57"W	36.99	5*39'14"	18.52'

CITY PROJECT NUMBER: XXXXXXXXX

PRELIMINARY PLAT

TRINITY FALLS PU8 WEST

226 RESIDENTIAL LOTS / 16 OPEN SPACES BEING 42.22 ACRES OUT OF THE J. EMBERSON SURVEY, ABSTRACT NO. 294

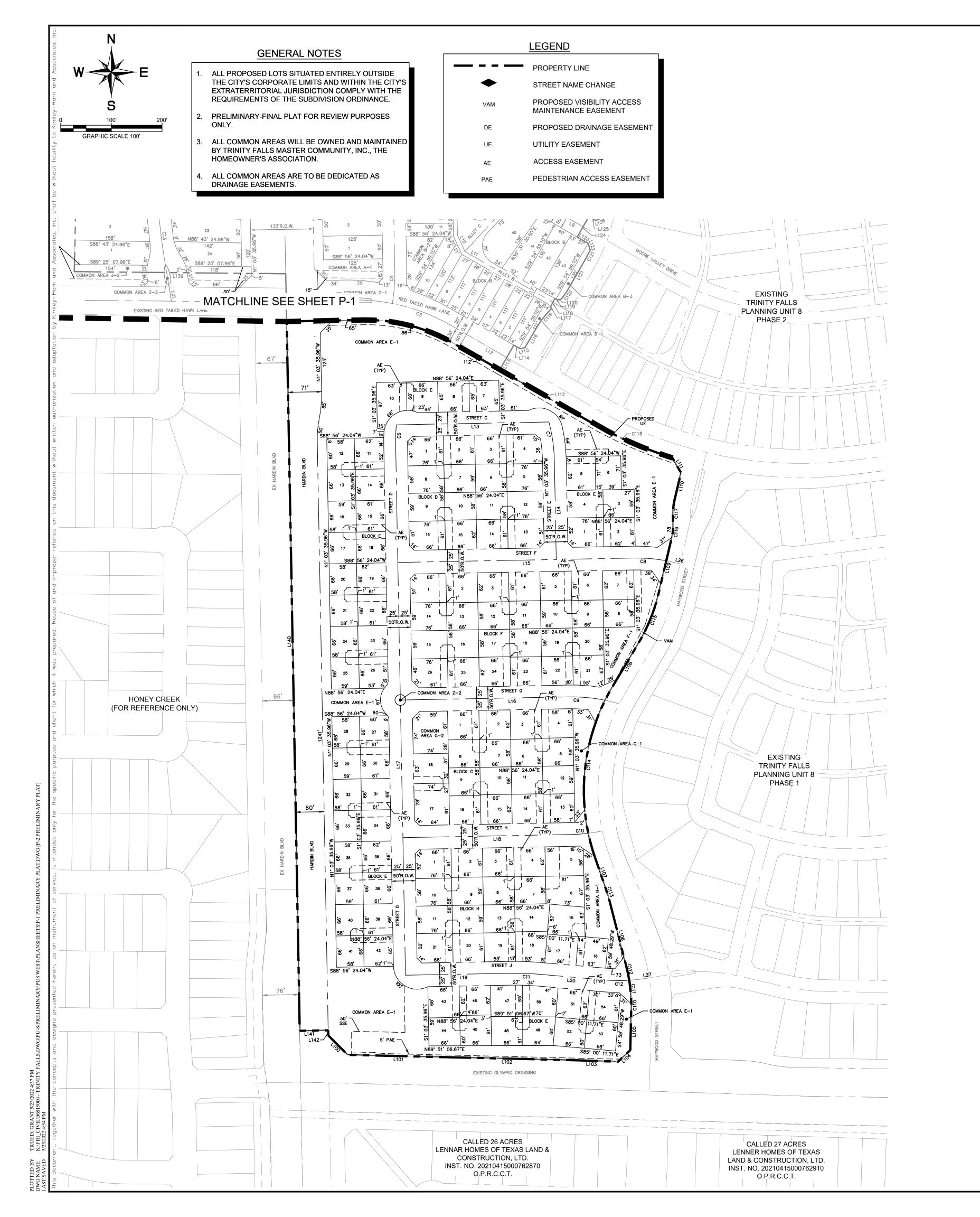
CITY OF MCKINNEY, COLLIN COUNTY, TEXAS

OWNER:	DEVELO
Frinity Falls Holding, LP 5900 S Lake Forest Drive Suite 350 McKinney, TX 75070 Fel: (713) 960-9977 Contact: Robert Dittihardt	Trinity F 5900 S Suite 35 McKinne Tel: (71 Contact

Falls Holding, LP S Lake Forest Drive, ney, TX 75070 13) 960-9977 t: Robert Dittihardt

6160 Warren Parkway, Suite 210 Frisco, TX 75034 Tel: (972) 335-3580 Contact: JACKSON D. WOODRUFF,

DESIGNEDDRAWNCHECKEDSCALEDATEKH PROJECT NO.LBCGSTJDWAS SHOWNMAY 2022068150295




APPROVED

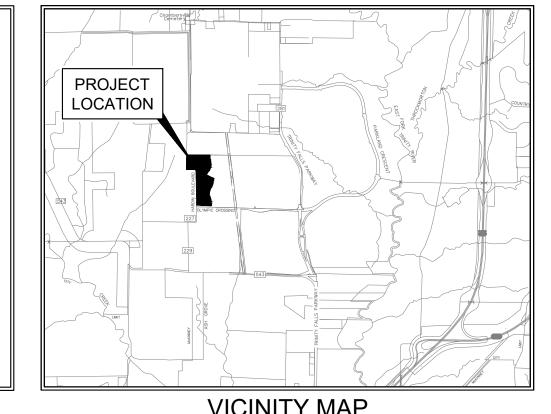
PLANNING AND ZONING COMMISSION CHAIRMAN CITY OF MCKINNEY, TEXAS

ATTEST

PLANNING AND ZONING COMMISSION CHAIRMAN CITY OF MCKINNEY, TEXAS

DATE





KEY MAP

VICINITY MAP

STRI	EET ALING	MENT LINE TABLE	STREET ALINGMENT CURVE TABLE						
LINE	LENGTH	BEARING	CURVE	RADIUS	LENGTH	CHORD BEARING	CHORD	DELTA	TANGENT
L13	321.72	N88*56'24.04"E	C6	350.00'	40.09'	S2°13'16"W	40.06	6*33'43"	20.06'
L14	206.98	N1°03'35.96"W	C7	350.00'	83.82'	N7 ° 55'15"W	83.62'	13°43'19"	42.11'
L15	497.00	N88°56'24.04"E	C8	350.00'	87.72'	N83*52'48"W	87.49	14 ° 21'36"	44.09'
L16	355.00	N88°56'24.04"E	С9	350.00'	107.92	N82°13'37"W	107.49	17*39'58"	54.39'
L17	1120.00	N1°03'35.96"W	C10	350.00'	66.03'	N83 * 32'09"E	65.93'	10°48'31"	33.11'
L18	355.00	N88*56'24.04"E	C11	600.00'	63.43'	N88°01'54"W	63.40'	6°03'24"	31.74'
L19	219.68	N88°56'24.04"E	C12	350.00'	85.80'	N87*58'26"E	85.59'	14°02'45"	43.12'
L20	137.47	N85°00'11.71"W							
L26	11.71	S76°41'59.67"E							
L27	8.57	N80°57'03.01"E							

PROF	PERTY BOUN	NDARY LINE TABLE		PRO	PERTY	BOUNDARY	CURVE	TABLE	
LINE	LENGTH	BEARING	CURVE	RADIUS	LENGTH	CHORD BEARING	CHORD	DELTA	TANGENT
L100	57.77	S44°52'15.84"E	C110	357.50'	33.21'	N0 ° 56'29"W	33.20'	5"19'19"	16.62'
L101	213.80	S88*38'35.96"E	C111	357.50'	34.09'	N6°20'02"W	34.07	5°27'47"	17.06'
L102	245.09	S88*38'35.96"E	C112	399.34	43.07'	N12 * 20'08"W	43.05'	6°10'47"	21.56'
L103	111.36	S88°09'35.96"E	C113	144.86	13.18'	N16*54'23"W	13.18'	512'50"	6.60'
L104	35.32	N46°46'47.49"E	C114	430.00'	377.40'	N5°43'22"E	365.40'	50 ° 17 ' 12"	201.82'
L105	78.77	N1°43'10.93"E	C115	370.00'	113.44'	N22°04'59"E	112.99'	17 ° 33'58"	57.17 '
L106	141.68	N14*23'08.09"W	C116	88.50'	21.68'	N6 ° 16'55"E	21.63'	14*02'10"	10.89'
L107	69.71	N19*25'14.33"W	C117	136.50'	33.44'	N6 ° 16'55"E	33.36'	14*02'10"	16.80'
L108	105.29	N30°51'57.97"E	C118	897.46	193.73	N66°15'25"W	193.35'	12*22'04"	97.24'
L109	122.92	N13°18'00.33"E							
L110	58.21	N13°18'00.33"E							
L111	36.41	N29*57'45.09"W							
L112	215.90	N60°05'00.90"W							
L140	1595.82	S1°03'35.96"E							
L141	60.00	N88°55'07.53"E							
L142	10.71	S1°05'55.71"E							

CITY PROJECT NUMBER: XXXXXXXXX

PRELIMINARY PLAT

TRINITY FALLS PU8 WEST

226 RESIDENTIAL LOTS / 16 OPEN SPACES BEING 42.22 ACRES OUT OF THE

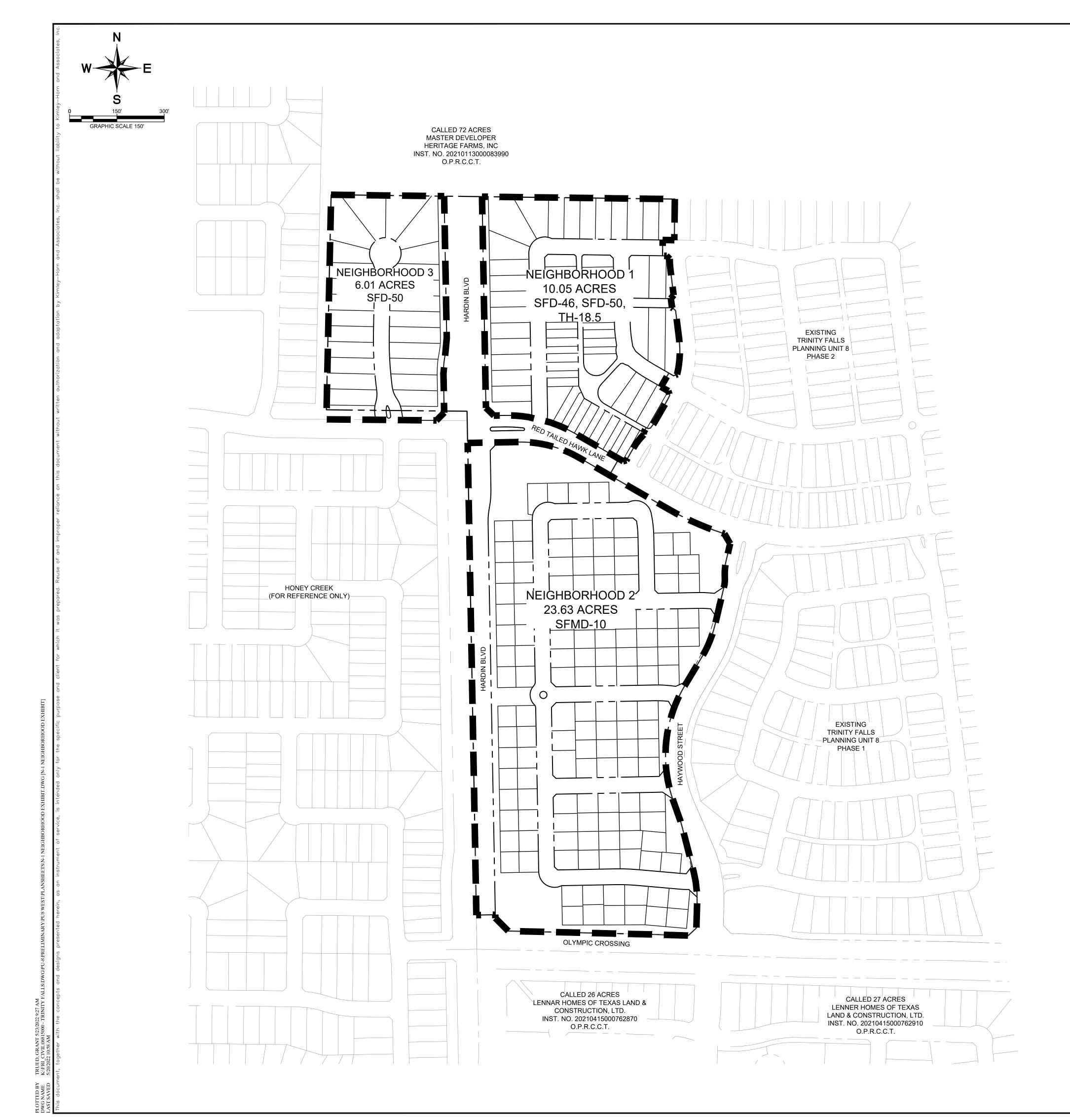
J. EMBERSON SURVEY, ABSTRACT NO. 294 CITY OF MCKINNEY, COLLIN COUNTY, TEXAS

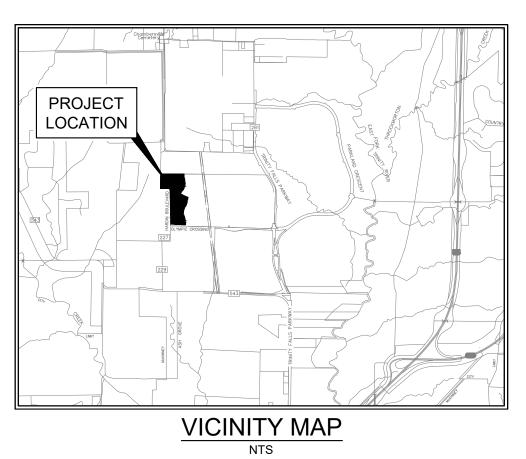
OWNER:
Trinity Falls Holding, LP
5900 S Lake Forest Drive
Suite 350
McKinney, TX 75070
Tel: (713) 960-9977
Contact: Robert Dittihardt

DEVELOPER: Trinity Falls Holding, LP 5900 S Lake Forest Drive, Suite 350 McKinney, TX 75070 Tel: (713) 960-9977 Contact: Robert Dittihardt

3160 Warren Parkway, Suite 210 Frisco, TX 75034 Tel: (972) 335-3580

Contact: JACKSON D. WOODRUFF, DESIGNED DRAWN CHECKED SCALE LBC GST JDW AS SHOWN MAY 2022 068150295





Trinity Falls Planning Unit 8 West									
LOT TYPES	SFD-46	SFD-50	TH-18.5	SFMD-10					
Neighborhood 1									
Block A		20							
Block B	4		39						
Block C	4								
		Neighborhood 2							
Block D				16					
Block E				54					
Block F				26					
Block G				18					
Block H				21					
		Neighborhood 3							
Block J		24							

NOTE:

- 1. PRELIMINARY FINAL PLAT FOR REVIEW PURPOSES
- 2. ALL PROPOSED LOTS SITUATED ENTIRELY OUTSIDE THE CITY'S CORPORATE LIMITS AND WITHIN THE CITY'S EXTRATERRITORIAL JURISDICTION COMPLY WITH THE SUBDIVISION ORDINANCE.

NEIGHBORHOOD EXHIBIT

TRINITY FALLS PU8 WEST

226 RESIDENTIAL LOTS / 16 OPEN SPACES BEING 42.22 ACRES OUT OF THE J. EMBERSON SURVEY, ABSTRACT NO. 294

CITY OF MCKINNEY, COLLIN COUNTY, TEXAS

OWNER:	ſ
Trinity Falls Holding, LP	l
5900 S Lake Forest Drive	l
Suite 350	l
McKinney, TX 75070	l
Tel: (713) 960-9977	l
Contact: Robert Dittihardt	
	1

DEVELOPER: Trinity Falls Holding, LP 5900 S Lake Forest Drive, Suite 350 McKinney, TX 75070 Tel: (713) 960-9977 Contact: Robert Dittihardt

ENGINEER/SURVEYOR: 6160 Warren Parkway, Suite 210 Frisco, TX 75034 Tel: (972) 335-3580 Contact: JACKSON D. WOODRUFF,

DESIGNEDDRAWNCHECKEDSCALEDATEKH PROJECT NO.LBCGSTJDWAS SHOWNMAY 2022068150295