

GENERAL NOTES:


1. ALL CORNERS ARE MARKED WITH CAPPED 1/2" IRON RODS STAMPED "KAZ" UNLESS OTHERWISE NOTED.

2. FLOOD STATEMENT: I HAVE REVIEWED THE F.E.M.A. FLOOD INSURANCE RATE MAP FOR THE CITY OF MCKINNEY, COMMUNITY NUMBER 480135 EFFECTIVE DATE 6-7-2017 AND THAT MAP INDICATES AS SCALED, THAT THIS PROPERTY IS WITHIN "NON-SHADED ZONE X" DEFINED AS "AREAS DETERMINED TO BE OUTSIDE THE 0.2% ANNUAL CHANCE FLOOD (500-YEAR)" AS SHOWN ON PANEL 260 K OF SAID MAP.

3. THE PURPOSE OF THIS FINAL PLAT IS TO CREATE SEVEN (7) LOTS FROM THREE (3) PREVIOUSLY NON-PLATTED TRACTS OF LAND.

4. NOTE: BEARINGS SHOWN HEREON ARE REFERENCED TO THE TEXAS COORDINATE SYSTEM OF 1983, NORTH CENTRAL ZONE (4202), AND ARE BASED ON THE NORTH AMERICAN DATUM OF 1983, 2011 ADJUSTMENT.

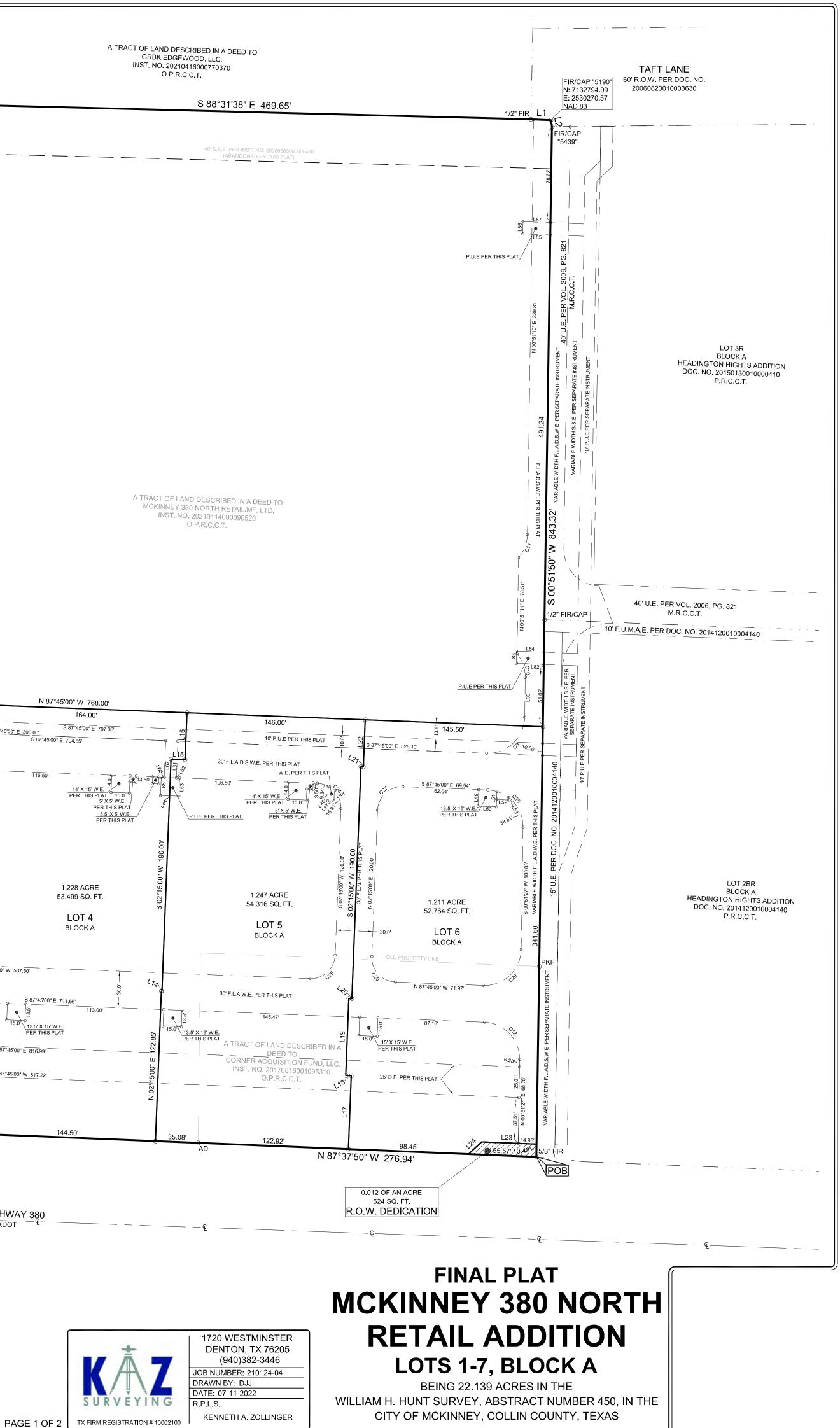


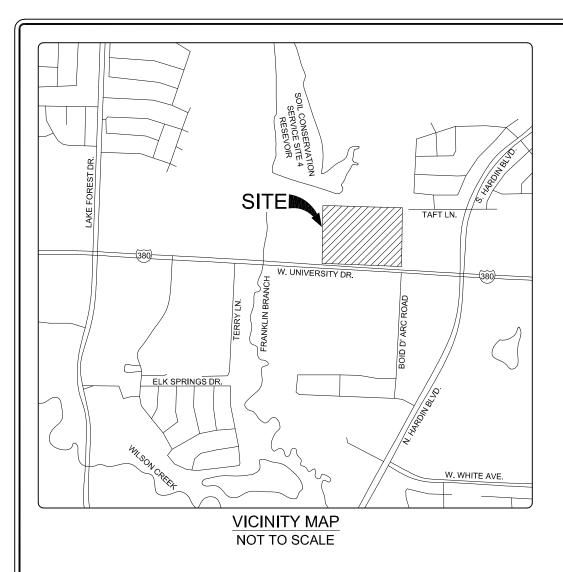


- = CENTERLINE OF R.O.W.

TBPLS FIRM #10002100







GENERAL NOTES:

1. ALL CORNERS ARE MARKED WITH CAPPED 1/2" IRON RODS STAMPED "KAZ" UNLESS OTHERWISE NOTED.

2. FLOOD STATEMENT: I HAVE REVIEWED THE F.E.M.A. FLOOD INSURANCE RATE MAP FOR THE CITY OF MCKINNEY, COMMUNITY NUMBER 480135 EFFECTIVE DATE 6-7-2017 AND THAT MAP INDICATES AS SCALED, THAT THIS PROPERTY IS WITHIN "NON-SHADED ZONE X" DEFINED AS "AREAS DETERMINED TO BE OUTSIDE THE 0.2% ANNUAL CHANCE FLOOD (500-YEAR)" AS SHOWN ON PANEL 260 K OF SAID MAP.

3. THE PURPOSE OF THIS FINAL PLAT IS TO CREATE SEVEN (7) LOTS FROM THREE (3) PREVIOUSLY NON-PLATTED TRACTS OF LAND.

4. NOTE: BEARINGS SHOWN HEREON ARE REFERENCED TO THE TEXAS COORDINATE SYSTEM OF 1983, NORTH CENTRAL ZONE (4202), AND ARE BASED ON THE NORTH AMERICAN DATUM OF 1983, 2011 ADJUSTMENT.

LINE	BEARING	DISTANCE	LINE	BEARING	DISTANCI
L1	S 87°31'31" E	16.45'	L45	N 20°15'00" W	3.37
L2	S 08°23'43" E	5.39'	L46	S 02°15'00" W	11.82
L3	S 89°54'04" E	28.27'	L47	S 87°45'00" E	5.00
_4	N 00°04'51" E	41.79'	L48	N 02°15'00" E	8.24
L5	N 47°17'38" E	42.58'	L49	S 02°15'00" W	13.50
L6	N 42°45'00" W	28.28'	L50	S 87°45'00" E	15.00
L7	N 76°43'19" W	50.28'	L51	N 02°15'00" E	12.55
L8	N 87°45'00" W	20.50'	L52	S 87°45'00" E	10.00
L9	S 87°45'00" E	11.50'	L53	N 02°15'00" E	1.87
L10	N 02°15'00" E	38.50'	L54	N 87°45'00" W	14.13
L11	N 87°45'00" W	10.00'	L55	N 42°41'25" W	24.59
L12	S 87°45'00" E	2.50'	L56	N 02°15'00" E	15.00
L13	N 02°15'00" E	38.50'	L57	S 87°45'00" E	15.00
L14	S 87°45'00" E	0.50'	L58	S 02°15'00" W	5.00
L15	S 87°45'00" E	11.50'	L59	S 87°45'00" E	10.00
L16	N 02°15'00" E	38.50'	L60	S 02°15'00" W	13.50
L17	N 02°15'00" E	60.16'	L61	S 02°15'00" W	30.00
L18	N 87°45'00" W	4.50'	L62	S 87°45'00" E	2.52
L19	N 02°15'00" E	63.00'	L63	S 02°15'00" W	15.00
L20	S 87°45'00" E	2.50'	L64	N 87°45'00" W	15.00
L21	S 87°45'00" E	2.00'	L65	N 02°15'00" E	15.00
_22	N 02°15'00" E	38.50'	L66	S 87°45'00" E	2.48
_23	N 87°45'00" W	44.95'	L67	N 02°15'00" E	30.00
_24	S 47°15'00" W	14.66'	L68	S 02°15'00" W	30.00
L25	N 02°15'00" E	2.37'	L69	S 87°45'00" E	2.52
L26	S 87°45'00" E	24.50'	L70	S 02°15'00" W	15.00
L27	S 02°15'00" W	8.50'	L71	N 87°45'00" W	15.00
L28	N 02°15'00" E	4.94'	L72	N 02°15'00" E	15.00
L29	S 87°45'00" E	25.00'	L73	S 87°45'00" E	2.48
L30	N 00°51'10" E	32.51'	L74	N 02°15'00" E	30.00
L31	N 24°18'54" W	11.63'	L75	N 42°41'25" W	30.44
L32	S 80°21'41" W N 69°45'00" E	12.96'	L76	S 02°15'00" W	14.98
L33	N 87°45'00" W	30.05'	L77	N 87°45'00" W	15.00
L34 L35	S 87°45'00" E	1.00'	L78 L79	N 02°15'00" E S 02°15'00" W	10.38
L35 L36	S 87°45'00" E		L79 L80	N 87°45'00" W	10.00
L30 L37	N 87°45'00" W	1.00'	L80 L81	N 02°15'00" E	15.8
L37 L38	S 87°45'00" E	1.00' 7.84'	L81	N 87°45'00" W	22.49
L30 L39	N 02°15'00" E	15.00'	L82	N 00°51'32" E	10.00
L39 L40	N 87°45'00" W	17.05	L83	S 87°45'00" E	22.49
L40 L41	S 20°15'00" E	17.05	L84 L85	N 87°45'00" W	22.43
L41 L42	N 69°45'00" E	15.00'	L85 L86	N 00°51'32" E	10.00
L42 L43	N 20°15'00" W	12.55'	L80 L87	S 87°45'00" E	22.52
L43 L44	N 69°45'00" E	12.00	201	507 7000 L	

		1	CURVE TABLE		
CURVE	RADIUS	ARC LENGTH	CHORD LENGTH	CHORD BEARING	DELTA
C1	30.00'	47.12'	42.43'	N 47°15'00" E	90°00'0
C2	30.00'	25.22'	24.49'	N 21°50'10" W	48°10'2
C3	30.00'	11.78'	11.71'	N 81°00'00" E	22°30'0
C4	30.00'	35.34'	33.33'	N 36°00'00" E	67°30'0
C5	29.50'	10.35'	10.29'	S 07°47'52" E	20°05'4
C6	1.50'	3.45'	2.74'	S 83°45'31" E	131°49'
C7	29.50'	14.46'	14.31'	N 16°17'21" E	28°04'4
C8	30.00'	40.57'	37.55'	S 49°00'24" E	77°29'1
C9	30.00'	47.86'	42.94'	N 46°33'05" E	91°23'5
C10	30.00'	20.92'	20.49'	N 19°07'11" W	39°56'4
C11	30.00'	20.91'	20.49'	N 20°49'31" E	39°56'4
C12	30.00'	46.39'	41.91'	N 43°26'46" W	88°36'2
C13	30.00'	41.64'	38.38'	S 52°29'16" W	79°31'2
C14	20.00'	4.79'	4.78'	S 17°27'07" E	13°43'3
C15	30.00'	47.12'	42.43'	N 42°45'02" W	89°59'5
C16	30.00'	40.90'	37.80'	S 41°18'20" W	78°06'4
C17	30.00'	6.22'	6.21'	S 86°18'20" W	11°53'1
C18	30.00'	47.12'	42.43'	N 42°45'00" W	90°00'0
C19	30.00'	47.12'	42.43'	N 47°15'00" E	90°00'0
C20	45.00'	17.67'	17.56'	N 81°00'00" E	22°30'0
C21	30.00'	58.90'	49.89'	S 54°00'00" E	112°30'
C22	30.00'	41.64'	38.38'	N 47°59'16" W	79°31'2
C23	30.00'	41.64'	38.38'	N 52°29'16" E	79°31'2
C24	20.00'	31.42'	28.28'	S 42°45'00" E	90°00'0
C25	20.00'	31.42'	28.28'	S 47°15'00" W	90°00'0
C26	20.00'	31.42'	28.28'	N 42°45'00" W	90°00'0
C27	20.00'	31.42'	28.28'	N 47°15'00" E	90°00'0
C28	30.00'	46.39'	41.91'	S 43°26'46" E	88°36'2
C29	30.00'	47.85'	42.94'	S 46°33'14" W	91°23'3
C30	3.50'	5.50'	4.95'	N 42°45'00" W	90°00'0
C31	3.50'	5.50'	4.95'	N 47°15'00" E	90°00'0
C32	3.50'	5.50'	4.95'	S 42°45'00" E	90°00'0
C33	3.50'	5.50'	4.95'	S 47°15'00" W	90°00'0
C34	3.50'	5.50'	4.95'	N 42°45'00" W	90°00'0
C35	3.50'	5.50'	4.95'	N 47°15'00" E	90°00'0
C36	3.50'	5.50'	4.95'	S 42°45'00" E	90°00'0
C37	3.50'	5.50'	4.95'	S 47°15'00" W	90°00'0

CITY OF MCKINNEY, TEXAS

PRESIDING OFFICER

DATE

ATTEST

APPROVED

BOARD, COMMISSION OR CITY SECRETARY CITY OF MCKINNEY, TEXAS

DATE

SURVEYOR: KAZ SURVEYING, INC. 1720 WESTMINSTER STREET DENTON, TEXAS 76205 PHONE: (940) 382-3446 TBPLS FIRM #10002100

OWNER: 1110 COWAN CELINA, TX 75009

STATE OF TEXAS COUNTY OF DENTON

WHEREAS, McKinney 380 North Retail/MF, LTD., and Corner Acquisition Fund, LLC., are the owners of all That certain tract of land situated in the William H. Hunt Survey, Abstract Number 450, in the City of McKinney, Collin County, Texas, being all of that called 0.988 of an acre tract of land described in a deed to Corner Acquisition Fund, LLC., as recorded in Document Number 20170816001095310 of the Official Public Records, Collin County, Texas (O.P.R.C.C.T.), all of that called 10.6315 acre tract of land described in a deed to McKinney 380 North Retail/MF, LTD., as recorded in Document Number 20210114000090520, O.P.R.C.C.T., and all of that called 10.1278 acre tract of land described in a deed to McKinney 380 North Retail/MF, LTD., as recorded in Document Number 20210114000090470, O.P.R.C.C.T., and being more particularly described by metes & bounds as follows; BEGINNING at a 5/8" iron rod found for corner in the North Right of Way line of West University Drive (U.S. Highway 380) being the Southeast corner of Lot 2BR in Block A of Headington Heights Addition as recorded in Document Number 2014120010004140 of the Plat Records, Collin County, Texas (P.R.C.C.T.),

THENCE North 87 degrees 37 minutes 50 seconds West, along said North Right of Way line and the South line of said called 0.988 of an acre tract, a distance of 276.94 feet to an aluminum disk found for corner in said North Right of Way line being the Southwest corner of said called 0.988 of an acre tract and Southerly Southeast corner of said called 10.6315 acre tract;

THENCE North 87 degrees 39 minutes 43 seconds West, along said North Right of Way line and the South line of said called 10.6315 acre tract, passing a 1/2" iron rod w/ red cap found in the North Right of Way line of same for the Southwest corner of said called 10.6315 acre tract at 519.62 feet, and continuing along said North Right of Way line and the South line of said called 10.1278 acre tract for a total distance of 682.64 feet to an aluminum disk found for an angle point in same; THENCE North 88 degrees 26 minutes 42 seconds West, continuing along said North Right of Way line and the South line of said called 10.1278 acre tract, a distance of 187.56 feet to an aluminum disk found for corner of a called 5.944 acre tract of land described in a deed to H.R. Lewis as recorded in Document Number 91-0070268. O.P.R.C.C.T.:

THENCE North 00 degrees 50 minutes 27 seconds East, along the West line of said called 10.1278 acre tract and the East line of said called 5.944 acre tract, a distance of 835.35 feet to a 1/2" iron rod w/cap stamped "KAZ" set for corner on a southerly line of a called 1140.849 acre tract of land described in a deed to Jen Texas 22, LLC., as recorded in Document Number 20200904001497270, O.P.R.C.C.T., being the Northwest corner of said called 10.1278 acre tract and Northeast corner of said called 5.944 acre tract THENCE South 88 degrees 32 minutes 09 seconds East, along the North line of said called 10.1278 acre tract and Southerly line of said called 1140.849 acre tract, a distance of 164.94 feet to a 1/2" iron rod w/cap stamped "PBS&J" for an angle point in same;

THENCE South 88 degrees 22 minutes 08 seconds East, continuing along said North line and said Southerly line along with the South line of a called 10.394 acre tract of land described in a deed to GRBK Edgewood, LLC., as recorded in Instrument Number 20210416000770370, O.P.R.C.C.T., a distance of 495.32 feet to a 1/2" iron rod found w/ red cap for corner in the South line of said called 10.394 acre tract for the Northeast corner of said called 10.1278 acre tract and the Northwest corner of said called 10.6315 acre tract; THENCE South 88 degrees 31 minutes 38 seconds East, along the North line of said called 10.6315 acre tract and the Westerly Southwest corner of Taft

Lane, a 60 foot wide Right of Way per Document Number 20060823010003630, P.R.C.C.T., THENCE South 87 degrees 31 minutes 31 seconds East, continuing along said North line and a common line of Taft Lane, a distance of 16.45 feet to a 1/2" iron rod w/cap stamped "5190" found for corner being the Northeast corner of said called 10.6315 acre tract at a re-entrant corner of Taft Lane; THENCE South 08 degrees 23 minutes 43 seconds East, along the East line of said called 10.6315 acre tract and continuing with said common line, a distance of 5.39 feet to a 1/2" iron rod w/cap stamped "5439" found for corner in said East line being a re-entrant corner of Taft Lane and the Northwest corner of Lot 3R in Block A of Headington Heights Addition as recorded in Document Number 20150130010000410, P.R.C.C.T.;

THENCE South 00 degrees 51 minutes 50 seconds West, continuing along the East line of said called 10.6315 acre tract and the West line of Lot 2BR at 403.59 feet, and continuing along the West line of Lot 2BR and the East line of said called 10.6315 acre tract passing a MAG nail found in the West line of said Lot 2BR being the Easterly Southeast corner of said called 0.988 of an acre tract at 687.40 feet, and continuing along the West line of said Lot 2BR and East line of said called 0.988 of an acre tract for a total distance of 843.32 feet to the POINT OF BEGINNING and containing 22.139 acres of land, more or less.

OWNER'S DEDICATION

NOW THEREFORE KNOW ALL MEN BY THESE PRESENTS:

THAT, MCKINNEY 380 NORTH RETAIL/MF, LTD., AND CORNER ACQUISITION FUND, LLC., DO HEREBY ADOPT THIS FINAL PLAT DESIGNATING THE HEREON DESCRIBED PROPERTY AS LOTS 1-7 IN BLOCK A OF THE HARDIN-380 ADDITION, BEING ALL OF THAT CALLED 0.988 OF AN ACRE TRACT OF LAND DESCRIBED IN A DEED TO CORNER ACQUISITION FUND, LLC., AS RECORDED IN DOCUMENT NUMBER 20170816001095310 OF THE OFFICIAL PUBLIC RECORDS, COLLIN COUNTY, TEXAS, AND ALL OF THAT CALLED 10.6315 ACRE TRACT OF LAND DESCRIBED IN A DEED TO MCKINNEY 380 NORTH RETAIL/MF, LTD., AS RECORDED IN DOCUMENT NUMBER 20210114000090520 OF THE OFFICIAL PUBLIC RECORDS, COLLIN COUNTY, TEXAS, AND ALL OF THAT CALLED 10.1278 ACRE TRACT OF LAND DESCRIBED IN A DEED TO MCKINNEY 380 NORTH RETAIL/MF, LTD., AS RECORDED IN DOCUMENT NUMBER 20210114000090470 OF THE OFFICIAL PUBLIC RECORDS, COLLIN COUNTY, TEXAS, AND DOES HEREBY DEDICATE TO THE PUBLIC USE FOREVER, THE STREETS AND EASEMENTS SHOWN HEREON FOR THE PURPOSE AS INDICATED. THE FIRELANE, MUTUAL ACCESS AND UTILITY EASEMENT BEING HEREBY DEDICATED FOR THE MUTUAL USE AND ACCOMMODATION OF THE CITY MCKINNEY AND ALL PUBLIC UTILITIES DESIRING TO USE OR USING SAME. ALL END ANY PUBLIC UTILITIES AND THE CITY OF MCKINNEY SHALL HAVE THE RIGHT TO REMOVE AND KEEP REMOVED ALL OR PARTS OF ANY BUILDING, FENCES, SHRUBS, TREES, OR OTHER IMPROVEMENTS OR GROWTHS, WHICH IN ANYWAY, ENDANGER OR INTERFERE WITH THE CONSTRUCTION, MAINTENANCE, OR EFFICIENCY OF ITS RESPECTIVE SYSTEMS ON SAID EASEMENTS, AND THE CITY OF MCKINNEY AND ALL PUBLIC UTILITIES SHALL, AT ALL TIMES, HAVE THE FULL RIGHT OF INGRESS AND AGREE TO OR FROM AND UPON SAID EASEMENTS FOR BE PURPOSE OF CONSTRUCTING, RECONSTRUCTING, INSPECTING, PATROLLING, MAINTAINING, AND ADDING TO OR REMOVING ALL OR PARTS OF ITS RESPECTIVE SYSTEMS, WITHOUT THE NECESSITY AT ANY TIME, OF PROCURING THE PERMISSION OF ANYONE. THE PLAT APPROVED SUBJECT TO ALL PLATTING ORDINANCES RULES, REGULATIONS AND RESOLUTIONS OF THE CITY OF MCKINNEY, TEXAS.

MCKINNEY 380 NORTH RETAIL/MF, LTD.

R. ERIC SEITZ, AGENT

DATE

CORNER ACQUISITION FUND, LLC.

SCOTT SORRELL, MANAGER/DIRECTOR

DATE

STATE OF TEXAS COUNTY OF COLLIN

BEFORE ME, THE UNDERSIGNED, A NOTARY PUBLIC IN AND FOR SAID COUNTY AND STATE, ON THIS DAY PERSONALLY APPEARED TO THE FOREGOING INSTRUMENT AND ACKNOWLEDGED TO ME THAT HE EXECUTED THE SAME FOR THE PURPOSES AND CONSIDERATIONS THEREIN.

WITNESS MY HAND AND SEAL OF OFFICE THIS THE _____ DAY OF _____, 2022.

NOTARY PUBLIC IN AND FOR THE STATE OF TEXAS

MY COMMISSION EXPIRES ON

COUNTY

STATE OF TEXAS COUNTY OF DALLAS

BEFORE ME, THE UNDERSIGNED, A NOTARY PUBLIC IN AND FOR SAID COUNTY AND STATE, ON THIS DAY PERSONALLY APPEARED SCOTT SORRELL, KNOWN TO ME TO BE THE PERSON WHOSE NAME IS SUBSCRIBED TO THE FOREGOING INSTRUMENT AND ACKNOWLEDGED TO ME THAT HE EXECUTED THE SAME FOR THE PURPOSES AND CONSIDERATIONS THEREIN. **CERTIFICATE OF SURVEYOR** WITNESS MY HAND AND SEAL OF OFFICE THIS THE _____ DAY OF _____, 2022. STATE OF TEXAS COUNTY OF DENTON NOTARY PUBLIC IN AND FOR THE STATE OF TEXAS I, KENNETH A. ZOLLINGER, REGISTERED PROFESSIONAL LAND SURVEYOR, DO HEREBY CERTIFY THAT THIS PLAT WAS ____COUNTY PREPARED FROM AND ACTUAL SURVEY MADE ON THE GROUND AND THAT THE MONUMENTS SHOWN HEREON WERE FOUND OR PLACED WITH 1/2" IRON RODS CAPPED "KAZ" UNDER MY DIRECTION AND SUPERVISION IN ACCORDANCE WITH THE ORDINANCES OF THE CITY OF McKINNEY, COLLIN COUNTY, TEXAS. KENNETH A. ZOLLINGER STATE OF TEXAS COUNTY OF DENTON BEFORE ME, THE UNDERSIGNED AUTHORITY, ON THIS DAY PERSONALLY APPEARED KENNETH A. ZOLLINGER, KNOWN TO ME TO BE THE PERSON WHOSE NAME IS SUBSCRIBED TO THE FOREGOING INSTRUMENT, AND ACKNOWLEDGED TO ME THAT HE/SHE EXECUTED THE SAME FOR THE PURPOSES AND CONSIDERATIONS THEREIN EXPRESSED AND IN THE CAPACITY THEREIN STATED. DAY OF _____ GIVEN UNDER MY HAND AND SEAL OF THE OFFICE THIS , 2021. NOTARY PUBLIC, DENTON COUNTY, TEXAS MY COMMISSION EXPIRES **FINAL PLAT** MCKINNEY 380 NORTH **RETAIL ADDITION** 1720 WESTMINSTER DENTON, TX 76205 (940)382-3446 LOTS 1-7, BLOCK A OWNER: ENGINEER: OB NUMBER: 210124-04 CABRE & ASSOCIATES CORNER ACQUISITION FUND, LLC. RAWN BY: DJJ BEING 22.139 ACRES IN THE LONG PRAIRIE ROAD #107-322 DATE: 07-11-2022

MY COMMISSION EXPIRES ON **CERTIFICATE OF APPROVAL** MCKINNEY 380 NORTH RETAIL/MF, LTD.

14228 MIDWAY RD. SUITE 204 DALLAS, TX 75244

FLOWER MOUND, TX 75022 PHONE: (214) 513-8764



TX FIRM REGISTRATION # 10002100 PAGE 2 OF 2

WILLIAM H. HUNT SURVEY, ABSTRACT NUMBER 450, IN THE CITY OF MCKINNEY, COLLIN COUNTY, TEXAS