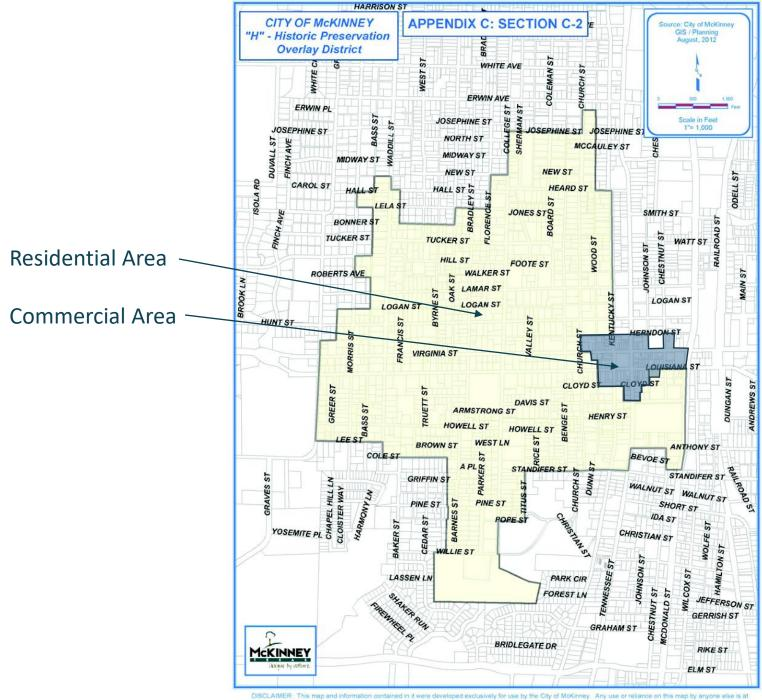
Historic Overlay District – COA's for Demolitions

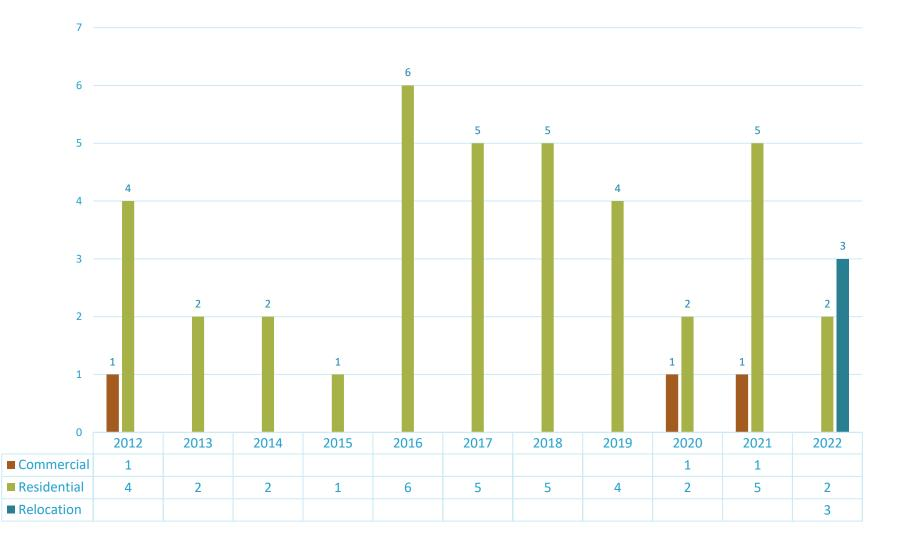
Informational

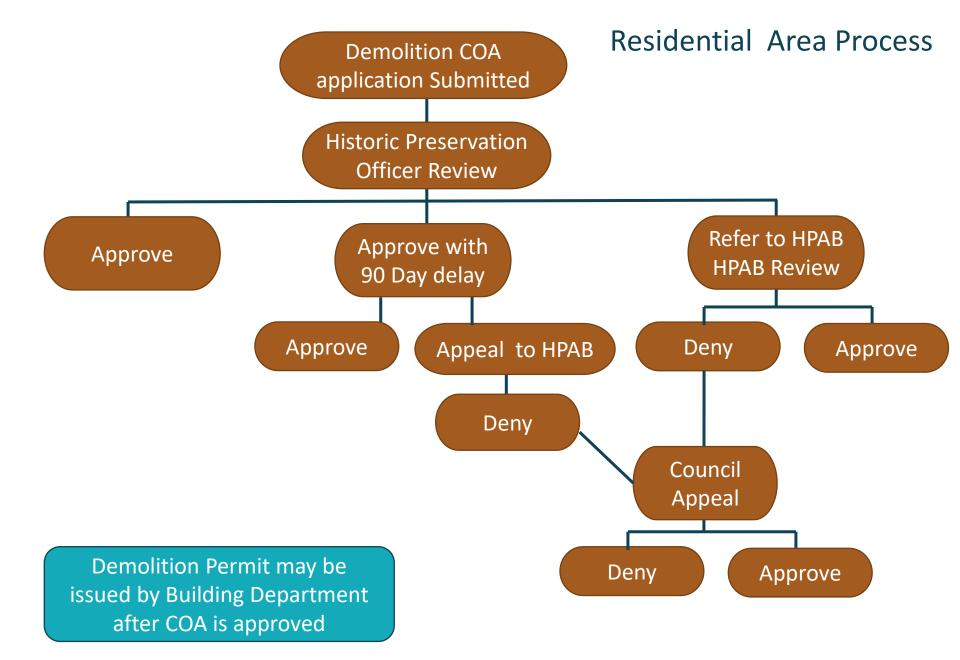
Council Work Session 9/6/2022



DISCLAIMER. This map and information contained in it were developed exclusively for use by the City of McKinney. Any use or reliance on this map by anyone else is at that party's risk and without liability to the City of McKinney, it's officials or employees for any discrepancies, errors, or variances which may exist.

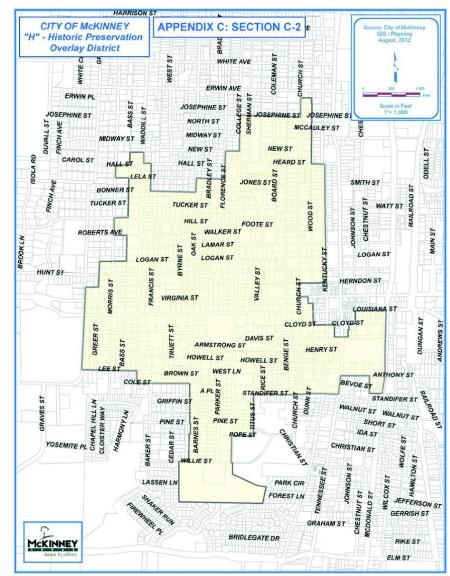
Primary Structure Historic District: Demolitions & Approvals in the Residential Area





Historic District Demolition Permit Review Criteria

- Secretary of the Interior's Standards for Rehabilitation and guidelines for rehabilitating historic buildings.
- Priority Rating of the Structure from the historic resources surveys
- Checklist of Design elements



DISCLAIMER. This map and information contained in it were developed exclusively for use by the City of McKinney. Any use or reliance on this map by anyone else is at that party's risk and without liability to the City of McKinney, it's officials or employees for any discrepancies, errors, or variances which may exist.

Proposed Residential Area Temporary Process Change

Primary Structure

Temporarily refer all demolition permits to the Historic Preservation Advisory Board (HPAB). Referral would include a staff recommendation.

Additional discussion on Historic Preservation, and Council Direction, anticipated by the end of the year.

Additional discussion may include review of Commercial Building Demolition Permit Process.

