RESOLUTION NO. 2022-09-____ (R)

A RESOLUTION OF THE CITY COUNCIL OF THE CITY OF McKINNEY, TEXAS, DETERMINING A PUBLIC NECESSITY TO ACQUIRE PROPERTY EASEMENT RIGHTS FOR PUBLIC USE BY EMINENT DOMAIN FOR WATER LINE AND TEMPORARY CONSTRUCTION EASEMENTS ASSOCIATED WITH THE FM 546 AND AIRPORT BLVD. WATER LINE PROJECT (WA4339); AUTHORIZING THE CITY MANAGER TO ESTABLISH PROCEDURES FOR ACQUIRING SAID EASEMENTS, AND TAKE ALL STEPS NECESSARY TO ACQUIRE THE NEEDED PROPERTY RIGHTS IN COMPLIANCE WITH ALL APPLICABLE LAWS AND RESOLUTIONS

- WHEREAS, the City Council of the City of McKinney, Texas, has determined that a public need and necessity exists for the construction of the FM 546 and Airport Blvd. Water Line Project (WA4339), the location of which is generally set forth in the map attached hereto as Exhibit B; and
- WHEREAS, the City Council has considered this project and has determined that a public necessity exists for the acquisition of Water Line and Temporary Construction Easements, as described on Exhibit A, Tract II, Tract III, and Tract IV respectively, attached hereto and incorporated herein for all purposes ("Property").

NOW, THEREFORE, BE IT RESOLVED BY THE CITY COUNCIL OF THE CITY OF McKINNEY, TEXAS:

- Section 1. All of the above premises to be true and correct legislative and factual findings of the City Council, and they are hereby approved, ratified and incorporated into the body of this resolution as if copied in their entirety.
- Section 2. That the City Council of the City of McKinney, Texas hereby authorizes the City Manager to execute documents, as needed, to acquire the necessary Property for the FM 546 and Airport Blvd. Water Line Project (WA4339).
- Section 3. That the City Council hereby finds and determines that a public use and necessity exists for the City of McKinney for the construction of the FM 546 and Airport Blvd. Water Line Project (WA4339), and to acquire the necessary Property in those certain tracts or parcels of land deemed necessary for that construction as identified in the construction plans and specifications as amended, together with all necessary appurtenances, additions and improvements on, over, under, and through that certain lot, tract or parcel of land described in Exhibit A, Tract II, Tract III, and Tract IV.

- Section 4. That the City Manager, or any individual he may so designate, is authorized and directed to negotiate for and to acquire the required Property for the City of McKinney, and to acquire said rights in compliance with State and Federal law. That the City Manager, or any individual he may so designate, is specifically authorized and directed to do each and every act necessary to acquire the needed Property including, but not limited to, the authority to negotiate, give notices, make written offers to purchase, prepare contracts, to engage a qualified appraiser of the Property to be acquired when such appraisal is necessary and, where necessary, the use of Eminent Domain to condemn the Property.
- Section 5. That the City Manager, or any individual he may so designate, is appointed as negotiator for the acquisition of the Property and, as such, the City Manager is authorized and directed to do each and every act and deed hereinabove specified or authorized by reference, subject to the availability of funds appropriated by the City Council for such purpose. That the City Manager is specifically authorized to establish the just compensation for the acquisition of the Property. That, if the City Manager or his designee determines that an agreement as to damages or compensation cannot be reached, then the City Attorney or his designee is hereby authorized and directed to file or cause to be filed, against the owners and interested parties of the subject Property, proceedings in eminent domain to acquire the above-stated interest in the Property.

DULY PASSED AND APPROVED BY THE CITY COUNCIL OF THE CITY OF McKINNEY. TEXAS ON THE 20th DAY OF SEPTEMBER 2022.

MICKINNEY, TEXAS ON THE 20" DAY OF SEPTEMBER 2022.		
	CITY OF McKINNEY, TEXAS:	
ATTEST:	GEORGE C. FULLER Mayor	
EMPRESS DRANE City Secretary JOSHUA STEVENSON Deputy City Secretary		
APPROVED AS TO FORM:		
MARK S. HOUSER City Attorney		

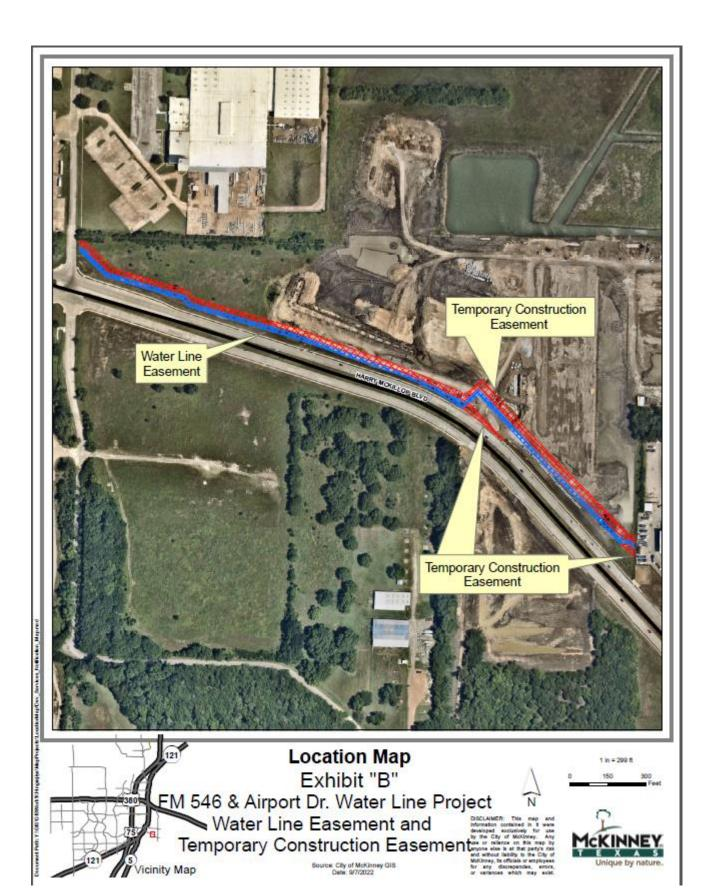


EXHIBIT "A" WATER LINE EASEMENT CITY OF McKINNEY, COLLIN COUNTY, TEXAS

Tract I

Being a tract of land, situated in the W. S. Richardson Survey, Abstract No. 747 and the Francis T. Duffan Survey, Abstract No. 287, in the City of McKinney, Collin County, Texas, and being a part of Tract 1, as described by deed to TDC-DRI McKINNEY PHASE I, L.L.C., as recorded under Document No. 20210923001939630, of the Official Public Records, Collin County, Texas (O.P.R.C.C.T.), said tract being more particularly described as follows:

COMMENCING at a 5/8" iron rod with a plastic cap stamped "SPARR" found for the northwesterly corner of said Tract 1, same being in the southerly line of Lot 1R, Black D, of McKINNEY INDUSTRIAL PARK NO. 2, an addition to the City of McKinney, as recorded in Volume 2008, Page 466, O.P.R.C.C.T., same being in the easterly monumented line of Couch Drive;

THENCE South 00"35"07" West, along the most westerly line of said Tract 1, some being the easterly manumented line of Couch Drive, a distance of 46.58' to the POINT OF BEGINNING of the herein described tract:

THENCE over and across said Tract 1, the following courses and distances:

South 89°24'53" East, a distance of 8.41' to a point for corner;

South 44"24'53" East, a distance of 17.28' to a point for corner;

North 45"14'48" East, a distance of 6.00' to a point for corner;

South 44"24'53" East, a distance of 17.00' to a point for corner;

South 45"14'26" West, a distance of 6.00' to a point for corner;

South 44°24'53" East, a distance of 107.01' to a point for corner;

South 72"20"05" East, a distance of 112.40" to a point for corner;

North 17"15'08" East, a distance of 5.00' to a point for corner;

South 72°20'05" East, a distance of 17.00' to a point for corner;

South 17"15'04" West, a distance of 5.00' to a point for corner;

South 72"20"05" East, a distance of 195.78' to a point for corner;

South 27°20'05" East, a distance of 28.28' to a point for corner;

South 72°20'05" East, a distance of 325.93' to a point for corner;

North 17"39"55" East, a distance of 5.00' to a point for corner;

South 72"20'05" East, a distance of 17.00' to a point for corner;

South 17°39'55" West, a distance of 5.00' to a point for corner;

South 72"20"05" East, a distance of 492.29' to a point for corner, being at the beginning of a curve to the right, having a radius of 1230.92', a central angle of 12"24"58", and a chord which bears, South 66"07"36" East, a chord distance of 266.22';

Thence along said curve to the right, in a southeasterly direction, an arc length of 266.75" to a point for corner;

(continued on Sheet 2 of 6)

DATE:	05/20/2021
SHEET NO .:	1 of 6
SCALE:	1" = 100'
CHK'D. BY:	M.B.A.
JOB NO.:	2019-0091

WATER LINE EASEMENT FRANCIS T. DUFFAN SURVEY ABSTRACT NO. 287 AND THE W. S. RICHARDSON SURVEY ABSTRACT NO. 747 CITY OF McKINNEY, COLLIN COUNTY, TEXAS

North Texas Surveying, L.L.C. Registered Professional Land Surveyors

EXHIBIT "A" WATER LINE EASEMENT CITY OF McKINNEY, COLLIN COUNTY, TEXAS

Tract I

(continued from Sheet 1 of 6)

North 30°04'53" East, a distance of 5.00' to a point for corner, being at the beginning of a curve to the right, having a radius of 1235.92', a central angle of 02°13'50", and a chord which bears, South 58'48'12" East, a chord distance of 48.11';

Thence along said curve to the right, in a southeasterly direction, an arc length of 48.11" to a point for corner:

North 46'03'24" East, a distance of 78.78' to a point for corner;

South 43°56'36" East, a distance of 66.57' to a point for corner;

North 46'03'24" East, a distance of 5.00' to a point for corner;

South 43'56'36" East, a distance of 15.00' to a point for corner;

South 46"03'24" West, a distance of 5.00' to a point for corner;

South 43"56'36" East, a distance of 715.31' to a point for corner;

North 46'03'24" East, a distance of 5.00' to a point for corner;

South 43"56'36" East, a distance of 24.19' to a point for corner;

South 87"52'59" East, a distance of 26.78' to a point for corner;

South 43'43'30" East, a distance of 19.64' to a point for corner in the most southerly east line of said Tract 1, same being in the westerly line of Lot 1R1, Block A, of IESI-McKINNEY ADDITION, an addition to the City of McKinney, as recorded in Volume 2009, Page 42, O.P.R.C.C.T.;

THENCE South 01"16'36" West, along the common line between said Tract 1 and Lot 1R1, a distance of 21.21' to a point for corner;

THENCE over and across said Tract 1, the following courses and distances:;

North 43'43'30" West, a distance of 28.56' to a point for corner;

North 87'52'59" West, a distance of 33.95' to a point for corner;

North 43'56'36" West, a distance of 806.93' to a point for corner;

South 46°03'24" West, a distance of 80.74' to a point for corner in the northeasterly manumented line of Harry McKillop Baulevard, same being in the southwesterly line of said Tract 1, said corner also being in a curve to the left, having a radius of 1215.92', a central angle of 15°08'36", and a chord which bears, North 64'45'47" West, a chord distance of 320.44';

Thence along said curve to the left, in a northwesterly direction, an arc length of 321.37', to a 5/8" iron rad with a plastic cap stamped "SPARR" found for corner;

THENCE continuing along the northeasterly monumented line of said Harry McKillop Boulevard, the following courses and distances:

North 72°20'05" West, a distance of 841.43' to a 5/8" iron rod with a plastic cap stamped "SPARR" found for corner:

North 27"20"05" West, a distance of 28.28' to a 5/8" iron rod with a plastic cap stamped "SPARR" found or corner;

(continued on Sheet 3 of 6)

DATE:	05/20/2021
SHEET NO,:	2 of 6
SCALE:	1" = 100'
CHK'D. BY:	M.B.A.
JOB NO.:	2019-0091

WATER LINE EASEMENT FRANCIS T. DUFFAN SURVEY ABSTRACT NO. 287 AND THE W. S. RICHARDSON SURVEY ABSTRACT NO. 747 CITY OF McKINNEY, COLLIN COUNTY, TEXAS

North Texas Surveying, L.L.C. Registered Professional Land Surveyors

EXHIBIT "A" WATER LINE EASEMENT CITY OF McKINNEY,

COLLIN COUNTY, TEXAS

Tract I

(continued from Sheet 2 of 6)

North 72"20"05" West, a distance of 322.70" to 5/8" iron rad with a plastic cap stamped "SPARR" found at the southeasterly end of a corner clip for the intersection of Harry McKillop Boulevard and Couch Drive;

THENCE North 44"24"53" West, along said corner clip, a distance of 141.91" to a 5/8" iron rod with a plastic cap stamped "SPARR" found for corner, in the easterly monumented line of said Couch Drive;

THENCE North 00"35"07" East, along said easterly monumented line of Couch Drive, same being the westerly line of said Tract 1, a distance of 12.79" to the POINT OF BEGINNING and containing 39,743 square feet or 0.912 acres of land, more or less.

LINE DATA TABLE		
NO.	BEARING	DISTANCE
L1	S89'24'53"E	8.41'
L2	S44'24'53"E	17.28
L3	N45"14'48"E	6.00'
L4	S44'24'53"E	17.00"
L5	S45"14"26"W	6.00
L6	N17"15"08"E	5.00
L7	S72'20'05"E	17.00
L8	S17*15*04"W	5.00
L9	N17'39'55"E	5.00'
L10	S72"20"05"E	17.00
L11	S17*39'55*W	5.00
L12	N46'03'24"E	5.00*
L13	S43'56'36"E	15.00"
L14	S46'03'24"W	5.00
L15	N46'03'24"E	5.00'
L16	S43'56'36"E	24.19
L17	S87'52'59"E	26.78
L18	S43'43'30"E	19.64
L19	N43'43'30"W	28.56



ABBREVIATIONS

I.R.F. = Iron Rod Found

(C.M.) = Controlling Monument

C.I.R.F. = Capped Iron Rod Found

M.R.C.C.T. = Map Records, Collin County, Texas

D.R.C.C.T. = Deed Records, Collin County, Texas

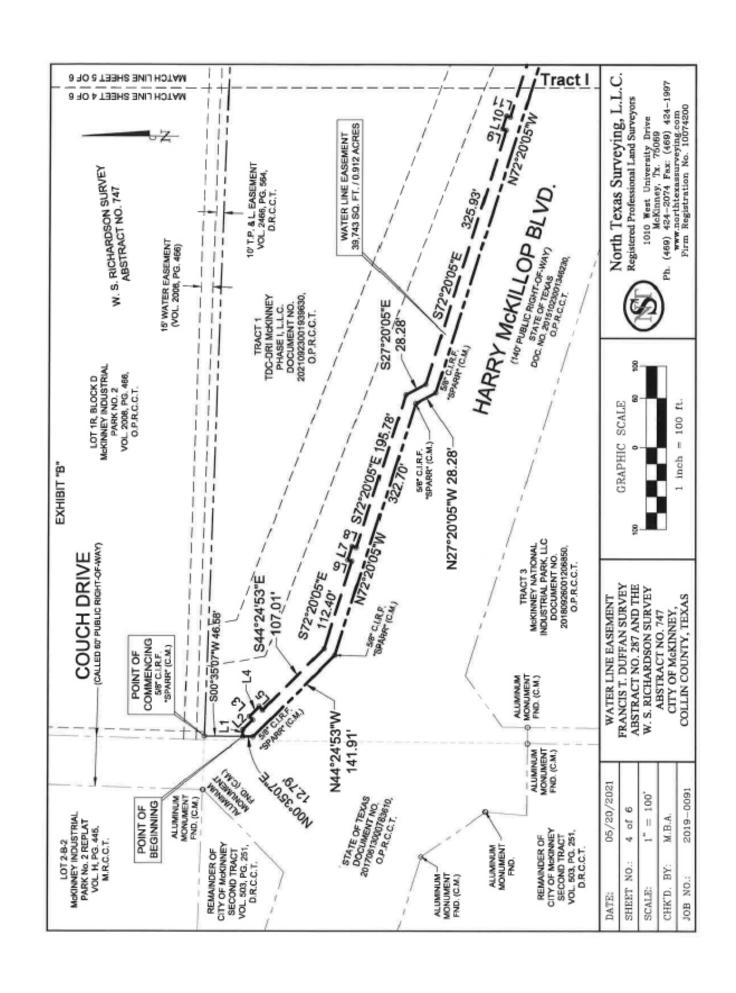
O.P.R.C.C.T. = Official Public Records, Callin County, Texas

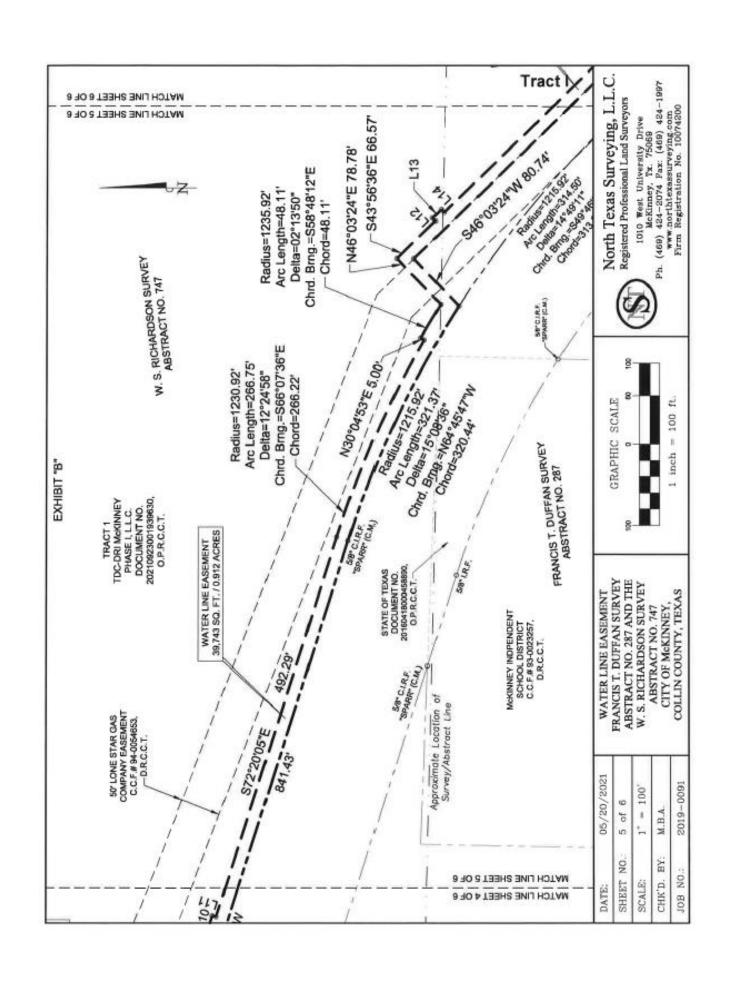
Bearings are based on the Horizontal and Vertical Control Datasheet, provided by Kimley-Horn, prepared by Baseline Corporation, dated June 02, 2015, for State Highway No. 5 (Cont. 0047; Sect. 04; Job 022). This metes and bounds description is accompanied by a survey plat of even date.

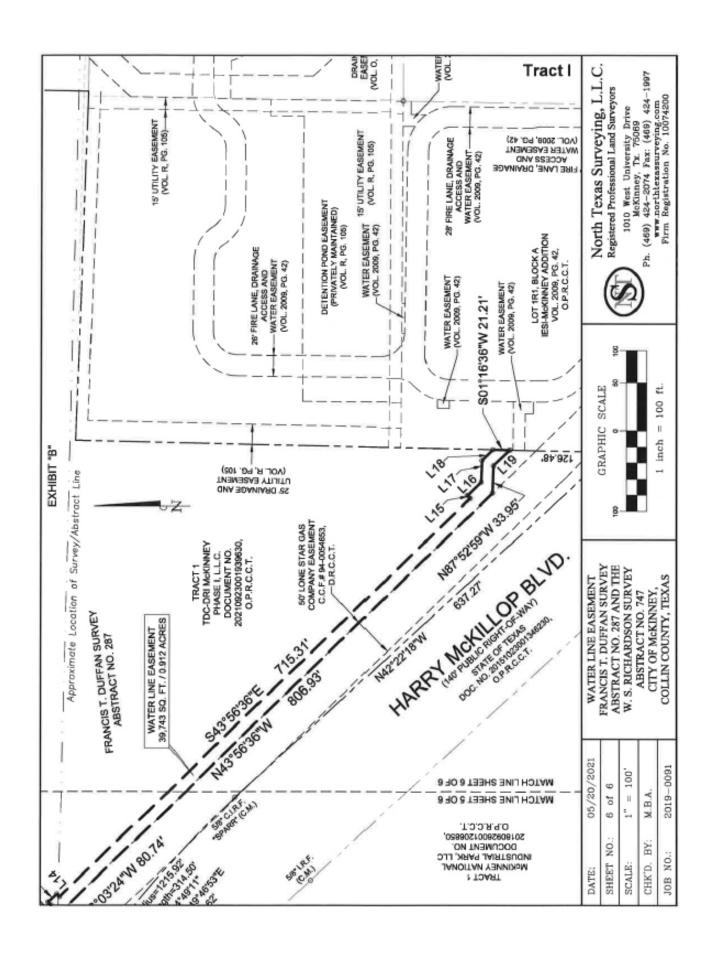
DATE:	05/20/2021
SHEET NO.:	3 of 6
SCALE;	1" = 100"
CHK'D. BY:	M.B.A.
JOB NO.:	2019-0091

WATER LINE EASEMENT FRANCIS T. DUFFAN SURVEY ABSTRACT NO. 287 AND THE W. S. RICHARDSON SURVEY ABSTRACT NO. 747 CITY OF McKINNEY, COLLIN COUNTY, TEXAS









Tract II

EXHIBIT "A" TEMPORARY CONSTRUCTION EASEMENT CITY OF McKINNEY, COLLIN COUNTY, TEXAS

Being a tract of land, situated in the W. S. Richardson Survey, Abstract No. 747 and the Francis T. Duffan Survey, Abstract No. 287, in the City of McKinney, Callin County, Texas, and being a part of Tract 1, as described by deed to TDC-DRI McKINNEY PHASE i, L.L.C., as recorded under Document No. 20210923001939630, of the Official Public Records, Callin County, Texas (O.P.R.C.C.T.), said tract being more particularly described as follows:

COMMENCING at a 5/8" iron rad with a plastic cap stamped "SPARR" found for the northwesterly corner of said Tract 1, same being in the southerly line of Lot 1R, Block D, of McKINNEY INDUSTRIAL PARK NO. 2, an addition to the City of McKinney, as recorded in Volume 2008, Page 466, O.P.R.C.C.T., same being in the easterly monumented line of Couch Drive;

THENCE South 00'35'07" West, along the most westerly line of said Troct 1, same being the easterly monumented line of Couch Drive, a distance of 26.58' to the **POINT OF BEGINNING** of the herein described tract;

THENCE over and across said Tract 1, the following courses and distances:

South 89"24"53" East, a distance of 16.69' to a point for corner;

South 44"24"53" East, a distance of 155.28' to a point for corner;

South 72°20'05" East, a distance of 316.99' to a point for corner;

South 27"20'05" East, a distance of 28.28' to a point for corner;

South 72"20"05" East, a distance of 786.72' to a point for corner;

South 68'48'36" East, a distance of 328.97" to a point for corner;

South 43'56'36" East, a distance of 22.50' to a point for corner;

North 46'03'24" East, a distance of 95.01' to a point for corner;

South 43'56'36" East, a distance of 833.19' to a point for corner;

South 87"52'59" East, a distance of 19.62' to a point for corner;

South 43'43'30" East, a distance of 7.76' to a point for corner in the most southerly east line of said Tract 1, same being in the westerly line of Lot 1R1, Block A, of IESI-McKINNEY ADDITION, an addition to the City of McKinney, as recorded in Volume 2009, Page 42, O.P.R.C.C.T.;

THENCE South 01"16"36" West, along the common line between said Tract 1 and Lot 1R1, a distance of 28.28' to a point for corner;

THENCE over and across said Tract 1, the following courses and distances:

North 43'43'30" West, a distance of 19.64' to a point for corner;

North 87"52'59" West, a distance of 26.78' to a point for corner;

North 43'56'36" West, a distance of 24.19' to a point for corner;

South 46'03'24" West, a distance of 5.00' to a point for corner;

(continued on Sheet 2 of 6)

DATE:	05/20/2021
SHEET NO.:	1 of 6
SCALE:	1" = 100'
CHK'D. BY:	M.B.A.
JOB NO.:	2019-0091

TEMPORARY CONSTRUCTION EASEMENT FRANCIS T. DUFFAN SURVEY ABSTRACT NO. 287 AND THE W. S. RICHARDSON SURVEY ABSTRACT NO. 747 CITY OF McKINNEY, COLLIN COUNTY, TEXAS

North Texas Surveying, L.L.C. Registered Professional Land Surveyors

Tract II

EXHIBIT "A" TEMPORARY CONSTRUCTION EASEMENT CITY OF McKINNEY, COLLIN COUNTY, TEXAS

(continued from Sheet 1 of 6)

North 43'56'36" West, a distance of 715.31' to a point for corner;

North 46'03'24" East, a distance of 5.00' to a point for corner;

North 43'56'36" West, a distance of 15.00' to a point for corner;

South 46'03'24" West, a distance of 5.00' to a point for corner;

North 43'56'36" West, a distance of 66.57' to a point for corner;

South 46'03'24" West, a distance of 78.78' to a point for corner, at the beginning of a curve to the left, having a radius of 1235.92', a central angle of 02"13"50", and a chord which bears, North 58'48'12" West, a chord distance of 48.11';

Thence along said curve to the left, in a northwesterly direction, an arc length of 48.11' to a point for corner:

South 30°04'53" West, a distance of 5.00' to a point for corner, at the beginning of a curve to the left, having a radius of 1230.92', a central angle of 12°24'58", and a chord which bears, North 66°07'36" West, a chord distance of 266.22';

Thence along said curve to the left, in a northwesterly direction, an arc length of 266.75' to a point for corner;

North 72°20'05" West, a distance of 492.29' to a point for corner;

North 17'39'55" East, a distance of 5.00' to a point for corner;

North 72"20"05" West, a distance of 17.00' to a point for corner;

South 17"39"55" West, a distance of 5.00' to a point for corner;

North 72°20'05" West, a distance of 325.93' to a point for corner;

North 27"20"05" West, a distance of 28.28' to a point for corner;

North 72°20'05" West, a distance of 195.78' to a point for corner;

North 17"5'04" East, a distance of 5.00' to a point for corner;

North 72°20'05" West, a distance of 17.00' to a point for corner;

South 17"15'08" West, a distance of 5.00' to a point for corner;

North 72'20'05" West, a distance of 112.40' to a point for corner;

North 44"24'53" West, a distance of 107.01' to a point for corner;

North 45"14"26" East, a distance of 6.00" to a point for corner;

North 44'24'53" West, a distance of 17.00' to a point for corner;

South 45"14"48" West, a distance of 6.00' to a point for corner;

North 44°24'53" West, a distance of 17.28' to a point for corner;

(continued on Sheet 3 of 6)

DATE:	05/20/2021
SHEET NO .:	2 of 6
SCALE:	1" = 100'
CHK'D. BY:	M.B.A.
JOB NO.:	2019-0091

TEMPORARY CONSTRUCTION EASEMENT FRANCIS T. DUFFAN SURVEY ABSTRACT NO. 287 AND THE W. S. RICHARDSON SURVEY ABSTRACT NO. 747 CITY OF McKINNEY, COLLIN COUNTY, TEXAS

North Texas Surveying, L.L.C. Registered Professional Land Surveyors

EXHIBIT "A" TEMPORARY CONSTRUCTION EASEMENT CITY OF McKINNEY, COLLIN COUNTY, TEXAS


Tract II

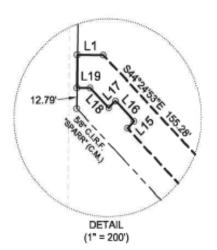
(continued from Sheet 2 of 6)

North 89"24"53" West, a distance of 8.41" to a point for corner in the easterly monumented line of said Couch Drive;

THENCE North 00'35'07" East, along said easterly monumented line of Couch Drive, same being the westerly line of said Tract 1, a distance of 20.01' to the POINT OF BEGINNING and containing 51,862 square feet or 1.191 acres of land, more or less.

	LINE DATA TABLE		
NO.	BEARING	DISTANCE	
L1	S89'24'53"E	16.69"	
L2	N87'52'59"W	26.78	
L3	N43'56'36"W	24.19	
L4	S46'03'24"W	5.00	
L5	N46'03'24"E	5.00"	
L6	N43'56'36"W	15.00"	
L7	S46'03'24"W	5.00"	
L8	S30'04'53"W	5.00'	
L9	N17'39'55"E	5.00'	
L10	N72'20'05"W	17.00	
L11	S17'39'55"W	5.00'	
L12	N17"15"04"E	5.00'	
L13	N72'20'05"W	17.00	
L14	S17"15'08"W	5.00'	
L15	N45"14"26"E	6.00"	
L16	N44'24'53"W	17.00	
L17	S45'14'48"W	6.00	
L18	N44'24'53"W	17.28'	
L19	N89*24*53*W	8.41	





ABBREVIATIONS

I.R.F. = Iron Rod Found

(C.M.) - Controlling Monument

C.I.R.F. = Copped Iron Rod Found

M.R.C.C.T. = Map Records, Collin County, Texas

D.R.C.C.T. = Deed Records, Collin County, Texas

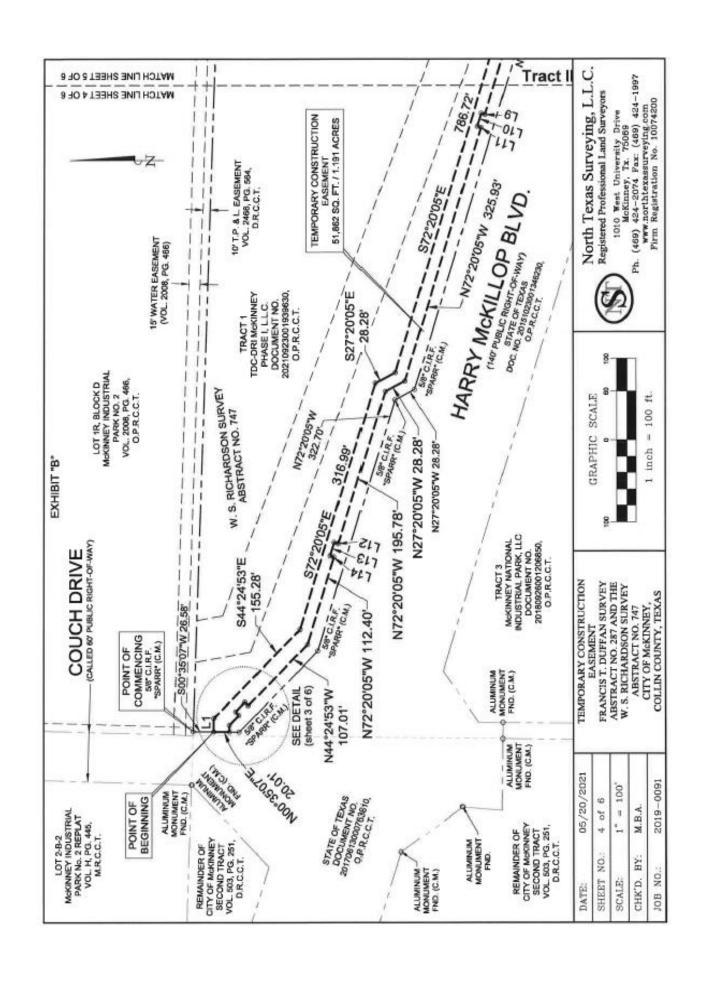
O.P.R.C.C.T. = Official Public Records, Collin County, Texas

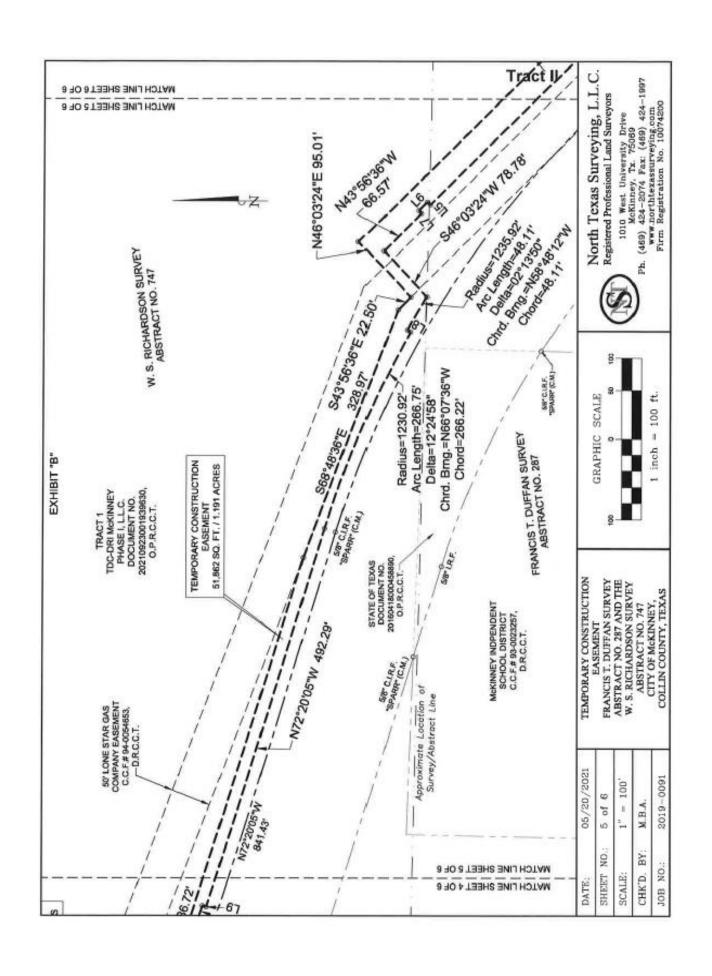
Bearings are based on the Horizontal and Vertical Control Datasheet, provided by Kimley-Horn, prepared by Baseline Corporation, dated June 02, 2015, for State Highway No. 5 (Cont. 0047; Sect. 04; Job 022). This metes and bounds description is accompanied by a survey plat of even date.

DATE:	05/20/2021
SHEET NO .:	3 of 6
SCALE:	1" = 100'
CHK'D. BY:	M.B.A.
JOB NO.:	2019-0091

TEMPORARY CONSTRUCTION
EASEMENT
FRANCIS T. DUFFAN SURVEY
ABSTRACT NO. 287 AND THE
W. S. RICHARDSON SURVEY
ABSTRACT NO. 747
CITY OF Mckinney,
COLLIN COUNTY, TEXAS

North Texas Surveying, L.L.C. Registered Professional Land Surveyors





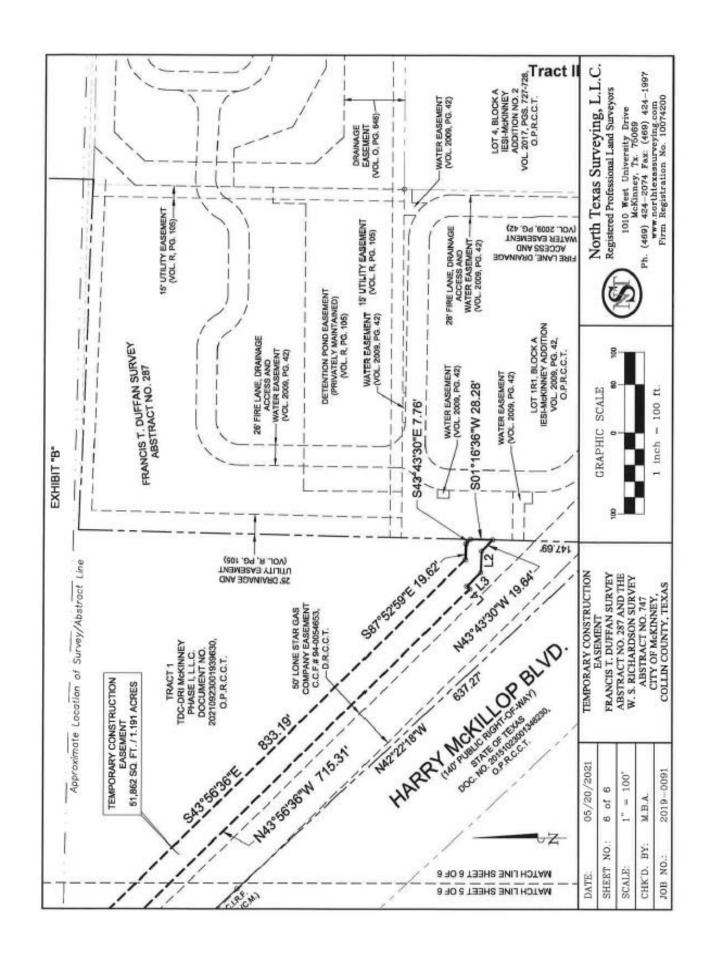


EXHIBIT "A" TEMPORARY CONSTRUCTION EASEMENT CITY OF McKINNEY, COLLIN COUNTY, TEXAS

Tract III

Being a tract of land, situated in the Francis T. Duffan Survey, Abstract No. 287, in the City of McKinney, Collin County, Texas, and being a part of Tract 1, as described by deed to TDC-DRI McKINNEY PHASE I, L.L.C., as recorded under Document No. 20210923001939630, of the Official Public Records, Collin County, Texas (0.P.R.C.C.T.), said tract being more particularly described as follows:

COMMENCING at a 5/8" Iron rod found for the most southerly corner of said Tract 1, same being in the westerly line of Lot 1R1, Black A, of IESI-McKINNEY ADDITION, an addition to the City of McKinney, as recorded in Volume 2009, Page 42, O.P.R.C.C.T., same also being in the northeasterly monumented line of Harry McKillop Boulevard;

THENCE North 01'16'36" East, along the common line between said Tract 1 and Lot 1R1, a distance of 93.44' to the POINT OF BEGINNING of the herein described tract;

THENCE over and across said Tract 1, the following courses and distances:

North 43°56'36" East, a distance of 76.27" to a point for corner;

South 87"52'59" East, a distance of 33.94' to a point for corner;

South 43'43'30" East, a distance of 28.57' to a point for corner in the common line between said Tract 1 and Lot 1R1;

THENCE South 01"16"36" West, a distance of 33.03" to the POINT OF BEGINNING and containing 1,232 square feet or 0.028 acres of land, more or less.





ABBREVIATIONS

I.R.F. = Iron Rod Found

(C.M.) = Controlling Monument

C.I.R.F. = Capped Iron Rod Found

M.R.C.C.T. = Map Records, Collin County, Texas

D.R.C.C.T. = Deed Records, Collin County, Texas

O.P.R.C.C.T. = Official Public Records, Collin County, Texas

Bearings are based on the Horizontal and Vertical Control Datasheet, provided by Kimley-Horn, prepared by Baseline Corporation, dated June 02, 2015, for State Highway No. 5 (Cont. 0047; Sect. 04; Job 022).

DATE:	05/20/2021
SHEET NO.:	1 of 2
SCALE:	1" = 100"
CHK'D. BY:	M.B.A.
JOB NO.:	2019-0091

TEMPORARY CONSTRUCTION
EASEMEN'T
0.028 ACRES
FRANCIS T. DUFFAN SURVEY
ABSTRACT NO. 287
CITY OF McKINNEY,
COLLIN COUNTY, TEXAS



North Texas Surveying, L.L.C. Registered Professional Land Surveyors

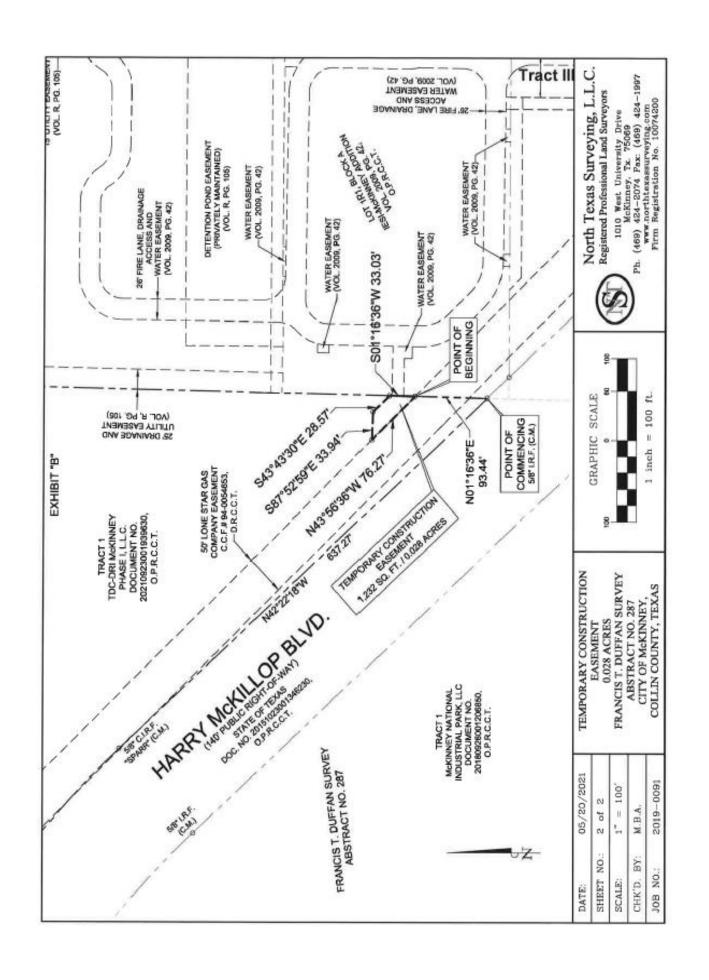


EXHIBIT "A" TEMPORARY CONSTRUCTION EASEMENT CITY OF McKINNEY, COLLIN COUNTY, TEXAS

Tract IV

Being a tract of land, situated in the Francis T. Duffan Survey, Abstract No. 287, in the City of McKinney, Collin County, Texas, and being a part of Tract 1, as described by deed to TDC-DRI McKINNEY PHASE I, L.L.C., as recorded under Document No. 20210923001939630, of the Official Public Records, Collin County, Texas (O.P.R.C.C.T.), said tract being more particularly described as follows:

COMMENCING at a 5/8" iron rod found for the most southerly corner of said Tract 1, same being in the westerly line of Lot 1R1, Black A, of IESI-McKINNEY ADDITION, on addition to the City of McKinney, as recorded in Volume 2009, Page 42, O.P.R.C.C.T., same also being in the northeosterly monumented line of Harry McKillop Boulevard;

THENCE North 42"22"18" West, along the northeasterly manumented line of Harry McKillop Boulevard, a distance of 637.27", to a point for corner, being at the beginning of a curve to the left, having a radius of 1215.92", a central angle of 04"31"25", and a chord which bears, North 44"38"01" West, a chord distance of 95.98";

Thence along said curve to the left, in a northwesterly direction, an arc length of 96.00' to the **POINT OF BEGINNING** of the herein described tract, and being in a curve to the left, having a radius of 1215.92', a central angle of 10"17"45", and a chord which bears, North 52"02"36" West, a chord distance of 218.20';

Thence along said curve to the left, in a northwesterly direction, an arc length of 218.50' to a point for corner;

THENCE over and across said Tract 1, the following courses and distances:

North 46'03'24" East, a distance of 30.74' to a point for corner;

South 43'56'36" East, a distance of 216.02' to the POINT OF BEGINNING and containing 2,607 square feet or 0.060 acres of land, more or less.





I.R.F. = Iron Rod Found

(C.M.) = Controlling Monument

C.I.R.F. = Capped Iron Rod Found

M.R.C.C.T. = Map Records, Collin County, Texas

D.R.C.C.T. = Deed Records, Collin County, Texas

O.P.R.C.C.T. = Official Public Records, Collin County, Texas

Bearings are based on the Harizontal and Vertical Control Datasheet, provided by Kimley-Horn, prepared by Baseline Corporation, dated June 02, 2015, for State Highway No. 5 (Cont. 0047; Sect. 04; Job 022).

DATE:	05/20/2021
SHEET NO.:	1 of 3
SCALE:	1" - 100'
CHK'D. BY:	M.B.A.
JOB NO.:	2019-0091

TEMPORARY CONSTRUCTION
EASEMENT
0.060 ACRES
FRANCIS T. DUFFAN SURVEY
ABSTRACT NO. 287
CITY OF McKINNEY,
COLLIN COUNTY, TEXAS



