



121

Vicinity Map

Notification Map

18-0002SUP

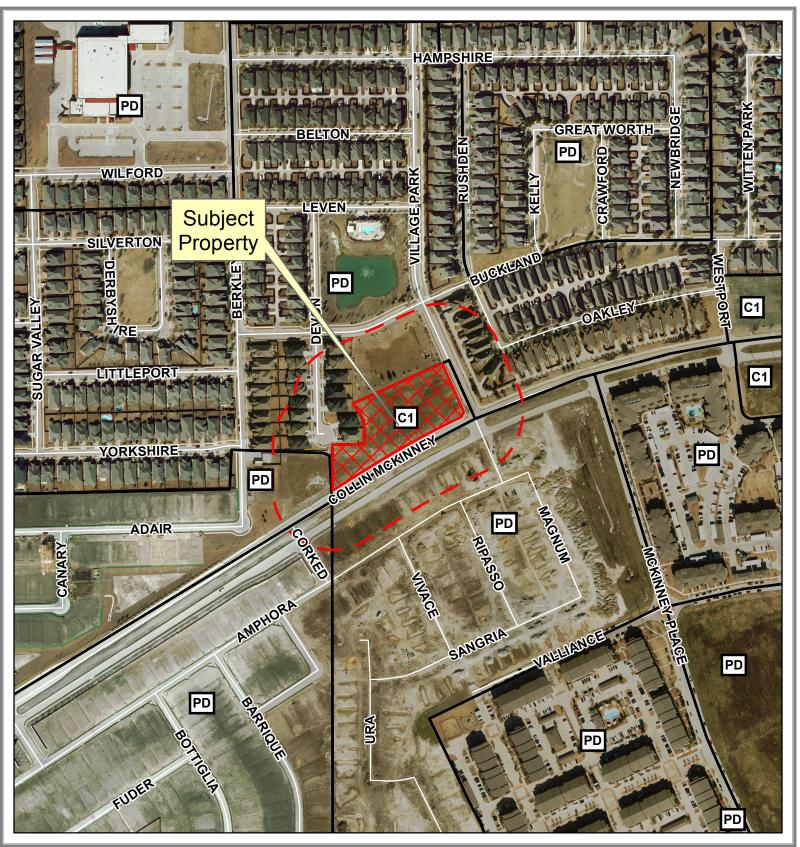
• = = • 200' Buffer

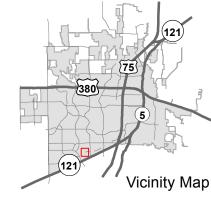
Source: City of McKinney GIS Date: 4/12/2018 0 180 360 Feet

DISCLAIMER: This map and information contained in it were developed exclusively for use by the City of McKinney. Any use or reliance on this map by anyone else is at that party's risk and without liability to the City of McKinney, its officials or employees for any discrepancies, errors, or variances which may exist.

Ν







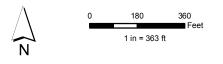
(121)

## Notification Map

18-0002SUP

200' Buffer

Source: City of McKinney GIS Date: 4/12/2018



DISCLAIMER: This map and information contained in it were developed exclusively for use by the City of McKinney. Any use or reliance on this map by anyone else is at that party's risk and without liability to the City of McKinney, its officials or employees for any discrepancies, errors, or variances which may exist.

