

2015 S MCDONALD ST

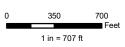


200' Buffer

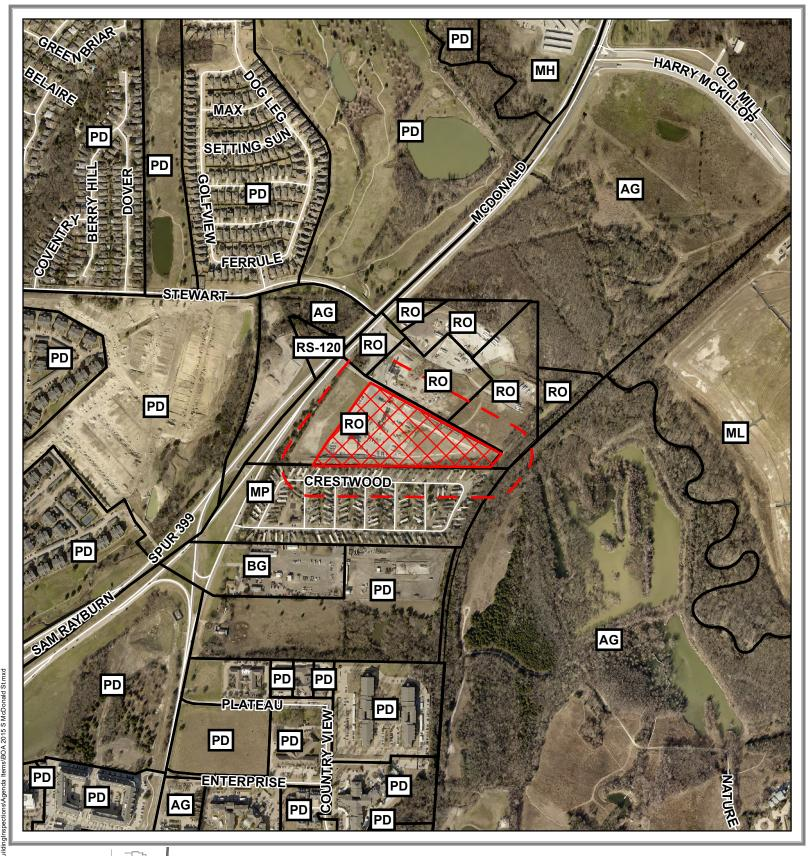
Source: City of McKinney GIS Date: 1/22/2020

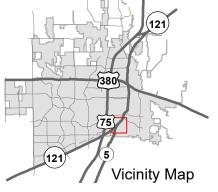


DISCLAIMER: This map and information contained in it were developed exclusively for use by the City of McKinney. Any use or reliance on this map by anyone else is at that party's risk and without liability to the City of McKinney, its officials or employees for any discrepancies, errors, or variances which may exist.



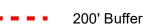






## Board of Adjustments Map

2015 S MCDONALD ST



Source: City of McKinney GIS Date: 1/22/2020



DISCLAIMER: This map and information contained in it were developed exclusively for use by the City of McKinney. Any use or reliance on this map by anyone else is at that party's risk and without liability to the City of McKinney, its officials or employees for any discrepancies, errors, or variances which may exist.

