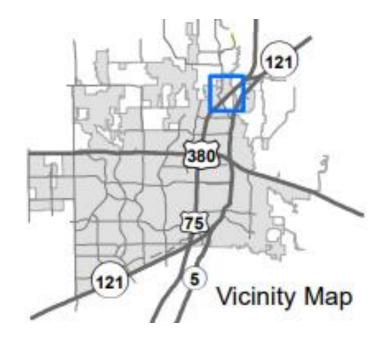
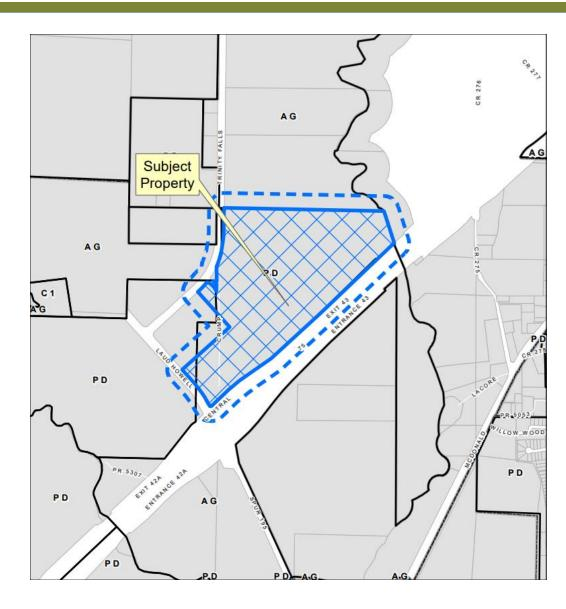
Wilson Mixed Use District

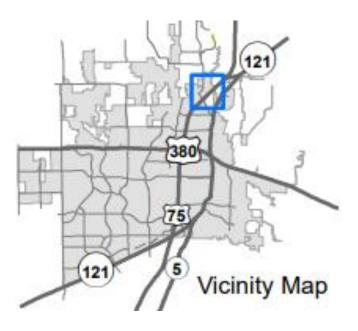
20-0147Z

Location Map



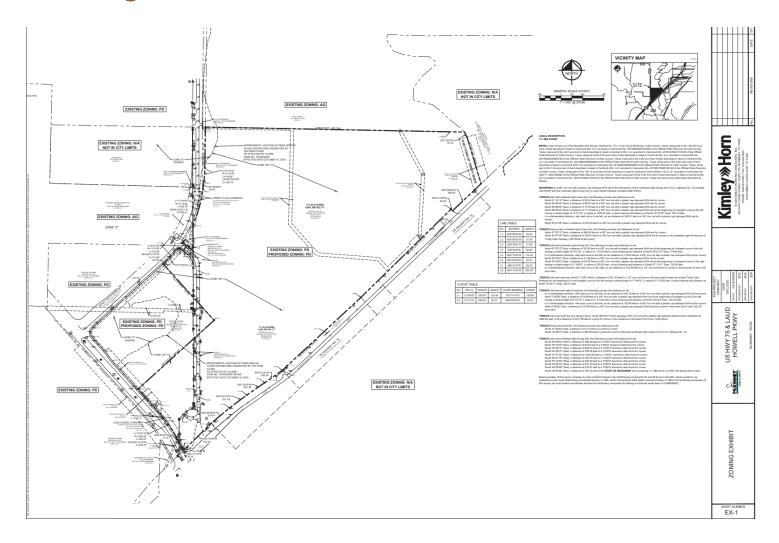


Aerial Exhibit





Proposed Zoning Exhibit



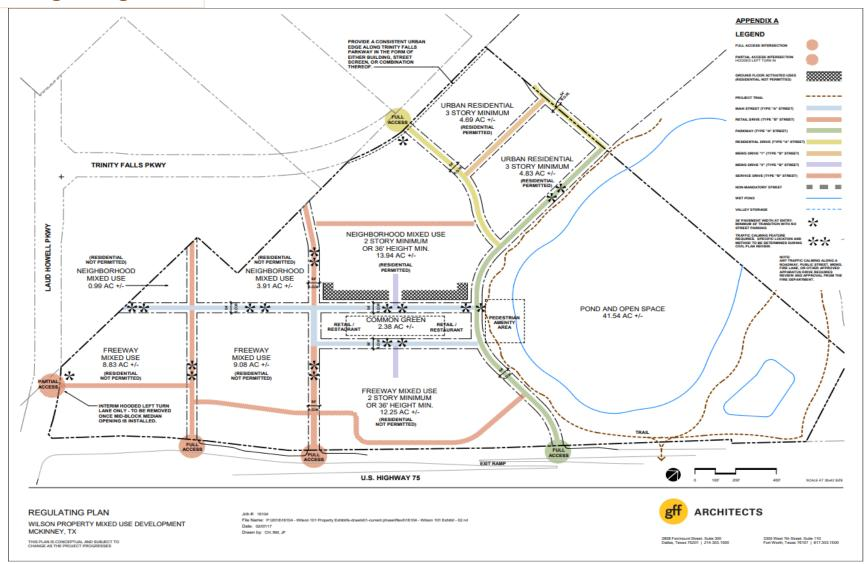
Proposed Zoning Request

The applicant is requesting to rezone the subject property from "PD" – Planned Development District to "PD" – Planned Development District, generally to allow for mixed uses and to modify the development standards, as further discussed below.

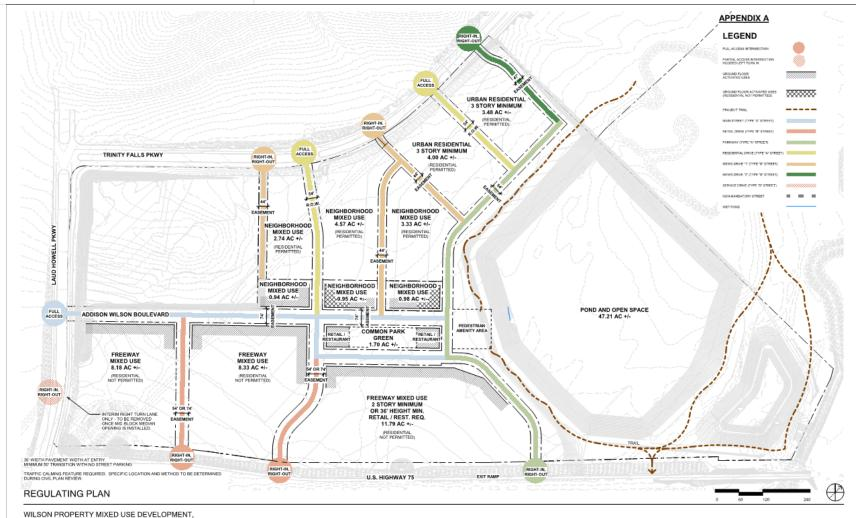
The applicant is requesting to rezone approximately 111 acres, generally for mixed uses, including commercial, retail, office, multifamily residential, and open space. The applicant has provided a regulating plan which divides the property into multiple sub-districts that stipulate the permitted uses, development standards and street regulations that each sub-district must follow.



Current Regulating Plan



Proposed Regulating Plan



WILSON PROPERTY MIXED USE DEVELOPMEN MCKINNEY, TX

Job #: 16104 Date: 2021 03 24 Drawn by: BM , JF Scale:

File Name: P12016/16104 - Wibon Districtly-drawk01-current phase/02-model_files/16104 - Illustrative Site Plan_v20.nrt Not for regulatory approval, permitting, or construction

