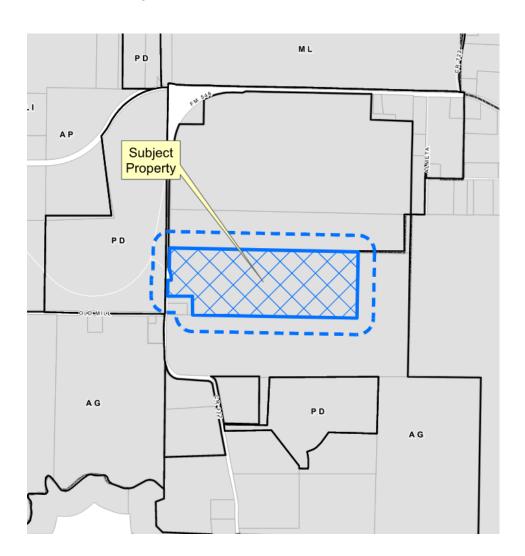
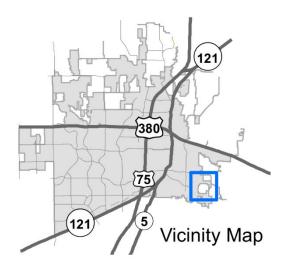
CR 317 Industrial Annexation and Zoning

21-0008A (Annexation)

21-0087Z (Zoning)

Location Map

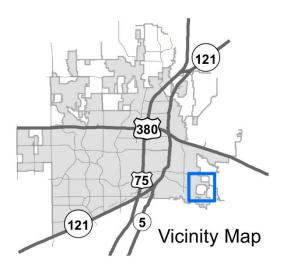






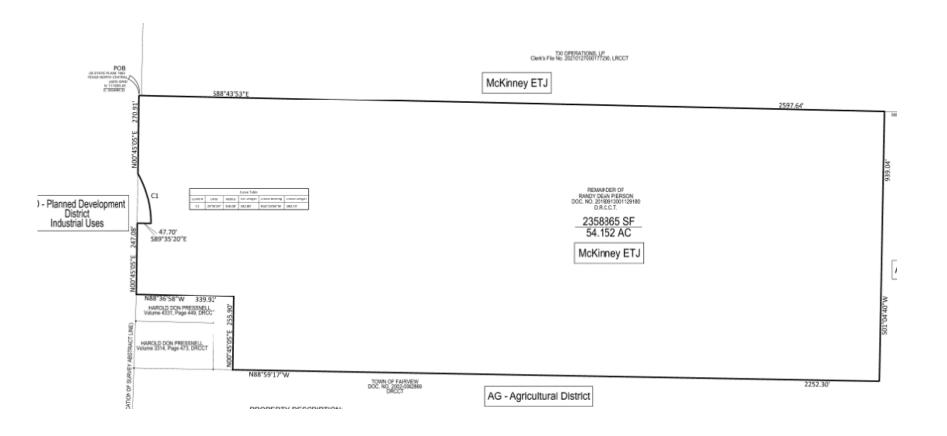
Aerial Exhibit







Proposed Zoning Exhibit



ANNEXATION ITEMS/INFORMATION

 Annexation Ordinance, including Municipal Services Plan



- Annexation Facilities Agreement



ZONING ITEMS/INFORMATION

- Proposed Zoning: "PD" Planned Development District
 - Light Industrial Uses
 - Rock, concrete construction recycling
 - Dirt and topsoil storage
 - 6' berm with cedar trees along southern property line



